1

3

5 6

7

8

9

10

11 12

> 13 14

1516

17

18 19

2021

22

23

24

## RESOLUTION NO. 20\_\_-

OF OF COUNTY RESOLUTION THE BOARD COMMISSIONERS OF BROWARD COUNTY, FLORIDA, TO AUTHORIZE **PUBLIC** HEARING TO VACATE PORTION ABANDON OF 10-FOOT EASEMENT OF WELLEBY CIVIC CENTER PLAT (PLAT BOOK 95, PAGE 29) AND DIRECTING THE CLERK TO PUBLISH NOTICE OF SUCH HEARING; PETITION NO. 2020-V-08

WHEREAS, it has been requested that the Board of County Commissioners of Broward County, Florida ("Board"), vacate, abandon, discontinue, and close a portion of a 10-foot utility easement of Welleby Civic Center Plat, as recorded in Plat Book 95, Page 29 of the Public Records of Broward County and is located at 10770 West Oakland Park Boulevard in the City of Sunrise, said lands situate, being and lying in Broward County, Florida, described as follows:

Sketch and legal descriptions attached hereto and made a part hereof as

### Exhibit A

WHEREAS, pursuant to Chapter 5, Article IX of the Broward County Code of Ordinances, this Board is required to hold a Public hearing before said property may be vacated, abandoned and closed, NOW, THEREFORE,

BE IT RESOLVED by the Board that a Public Hearing shall be held at 10:00 A.M., on Tuesday, December 8, 2020, in Room 422 of the Broward County Governmental Center located at 115 South Andrews Avenue, Fort Lauderdale, Florida, to consider the vacation and abandonment of this property.

1	BE IT FURTHER RESOLVED that the Clerk of this Board be and is hereby authorized			
2	and directed to publish said notice of Public hearing in the South Florida Sun-Sentinel newspaper			
3	at least two (2) weeks prior to said date, inviting interested persons to appear and be heard at the			
4	place and time herein specified.			
5				
6	ADOPTED this day of, 20			
7				
8				
9				
10				
11				
12				
13				
14				
15				
16				
17				
18				
19				
20				
21				
22				
<ul><li>23</li><li>24</li></ul>				
∠4				

Stoner & associates, inc. SURVEYORS - MAPPERS 4341 S.W. 62nd Avenue

Florida Licensed Surveying and Mapping Business No. 6633

Tel. (954) 585-0997 Fax (954) 585-3927

## EXHIBIT "A"

## LEGAL DESCRIPTION OF 10-FOOT WIDE UTILITY EASEMENT VACATION

SUNRISE MUNICIPAL COMPLEX CITY OF SUNRISE, BROWARD COUNTY, FLORIDA SECTION 19, TOWNSHIP 49 SOUTH, RANGE 41 EAST

### LEGAL DESCRIPTION:

Davie, Florida 33314

A PORTION OF AN EXISTING 10-FOOT WIDE UTILITY EASEMENT AS SHOWN ON THE PLAT OF WELLEBY CIVIC CENTER, RECORDED IN PLAT BOOK 95, PAGE 29, OF THE PUBLIC RECORDS OF BROWARD COUNTY, FLORIDA, SAID EASEMENT BEING MORE PARTICULARLY DESCRIBED AS FOLLOWS:

COMMENCE AT THE SOUTHEAST CORNER OF THE SOUTH ONE-HALF (S. 1/2) OF SECTION 19, TOWNSHIP 49 SOUTH, RANGE 41 EAST;

THENCE N.01'26'06"W., ALONG THE EAST LINE OF THE SAID SOUTH ONE-HALF (S. 1/2), A DISTANCE OF 100.00 FEET TO A POINT OF CURVATURE OF A TANGENT CURVE CONCAVE TO THE SOUTHWEST;

THENCE NORTHERLY AND NORTHWESTERLY ALONG THE ARC OF SAID CURVE TO THE LEFT, HAVING A CENTRAL ANGLE OF 18"12'47" AND A RADIUS OF 1,000.00 FEET, FOR AN ARC DISTANCE OF 317.88 FEET, TO A POINT OF TANGENCY;

THENCE N.19<sup>3</sup>8'44"W., ALONG A LINE TANGENT TO THE LAST DESCRIBED CURVE, A DISTANCE OF 508.14 FEET, TO A POINT OF INTERSECTION OF THE EASTERLY EXTENSION OF THE NORTH RIGHT—OF—WAY LINE OF JOSHLEE BOULEVARD, SAID NORTH RIGHT—OF—WAY LINE BEING COINCIDENT WITH THE SOUTH LINE OF PARCEL A, "26 ACRES", RECORDED IN PLAT BOOK 120, PAGE 7, OF SAID PUBLIC RECORDS;

THENCE S.70°21'16"W., ALONG SAID EASTERLY EXTENSION AND SAID NORTH RIGHT-OF-WAY LINE, A DISTANCE OF 168.54 FEET, TO A POINT OF CURVATURE OF A TANGENT CURVE CONCAVE TO THE NORTHWEST;

THENCE SOUTHWESTERLY AND WESTERLY ALONG THE ARC OF SAID CURVE TO THE RIGHT, HAVING A CENTRAL ANGLE OF 18'54'11" AND A RADIUS OF 260.00 FEET, FOR AN ARC DISTANCE OF 85.78 FEET, TO POINT OF TANGENCY;

THENCE S.89°15'27"W., ALONG A LINE TANGENT TO THE LAST DESCRIBED CURVE, ALONG SAID NORTH RIGHT-OF-WAY LINE, A DISTANCE OF 1814.86 FEET TO A POINT OF CURVATURE OF A TANGENT CURVE CONCAVE TO THE NORTHEAST;

THENCE WESTERLY AND NORTHWESTERLY ALONG THE ARC OF SAID CURVE TO THE RIGHT, HAVING A CENTRAL ANGLE OF 28°45'40" AND A RADIUS OF 760.00 FEET, FOR AN ARC DISTANCE OF 381.50 FEET, TO A POINT OF COMPOUND CURVATURE OF A TANGENT CURVE CONCAVE TO THE NORTHEAST;

THENCE NORTHWESTERLY ALONG THE ARC OF SAID CURVE TO THE RIGHT, HAVING A CENTRAL ANGLE OF 29°28'45" AND A RADIUS OF 340.02 FEET, FOR AN ARC DISTANCE OF 174.94 FEET, TO A POINT TANGENCY;

THENCE N.32°30'09"W., ALONG A LINE TANGENT TO THE LAST DESCRIBED CURVE, A DISTANCE OF 51.27 FEET, TO A POINT OF CURVATURE OF A TANGENT CURVE CONCAVE TO THE SOUTHWEST:

THENCE NORTHWESTERLY, ALONG THE ARC OF SAID CURVE TO THE LEFT, HAVING A CENTRAL ANGLE OF 13°44'44" AND A RADIUS OF 864.56 FEET, FOR AN ARC DISTANCE OF 207.41 FEET (THE PREVIOUS SIX COURSES BEING COINCIDENT WITH THE NORTHERLY AND NORTHEASTERLY RIGHT-OF-WAY LINE OF SAID JOSHLEE BOULEVARD) TO THE MOST SOUTHERLY CORNER OF SAID WELLEBY CIVIC CENTER:

THENCE N.83'05'55"E., ALONG THE MOST SOUTHERLY SOUTH LINE OF SAID WELLEBY CIVIC CENTER, A DISTANCE OF 12.88 FEET, TO THE POINT OF BEGINNING OF SAID EASEMENT;

THENCE CONTINUE N.83°05'55"E., ALONG SAID MOST SOUTHERLY LINE A DISTANCE OF 161.85 FEET;

SEE SHEET 2 OF 5 FOR A CONTINUATION OF THE LEGAL DESCRIPTION SHOWN HEREON.

N/A

#### CERTIFICATE:

THIS IS TO CERTIFY THAT THE SKETCH AND LEGAL DESCRIPTION SHOWN HEREON IS ACCURATE AND CORRECT TO THE BEST OF MY KNOWLEDGE AND BELIEF. I FURTHER CERTIFY THAT THIS SKETCH AND LEGAL DESCRIPTION WAS PREPARED IN ACCORDANCE WITH THE STANDARDS OF PRACTICE FOR SURVEYING ESTABLISHED BY THE BOARD OF PROFESSIONAL SURVEYORS AND MAPPERS IN CHAPTER 5J-17, FLORIDA ADMINISTRATIVE CODES, PURSUANT TO SECTION 472.027, FLORIDA STATUTES.

REVISIONS DATE MADE REVISIONS PER BRO. CO. 6/9/2020 **JDS** 

THE MATERIAL SHOWN HEREON IS THE PROPERTY OF STONER & ASSOCIATES, INC. AND SHALL NOT BE REPRODUCED IN WHOLE OR IN PART WITHOUT PERMISSION OF STONER & ASSOCIATES, INC.

DATE OF SIGNATURE: 6/9/20 JAMES D. STONER

PROFESSIONAL SURVEYOR AND MAPPER NO. 4039 - STATE OF FLORIDA FIELD BOOK

DATE OF SKETCH: DRAWN BY CHECKED BY JDS 11/20/19 LSG

4039 STATE OF ORIOP

SHEET 1 OF 5

**ESMT** 0. 4 0. 4

Exhibit 2 Page 4 of 7

4341 S.W. 62nd Avenue Davie, Florida 33314

STONER & ASSOCIATES, INC.

SURVEYORS - MAPPERS

Florida Licensed Surveying
and Mapping Business No. 6633

Tel. (954) 585-0997 Fax (954) 585-3927

## EXHIBIT "A"

## LEGAL DESCRIPTION 10-FOOT WIDE UTILITY EASEMENT VACATION

SUNRISE MUNICIPAL COMPLEX
CITY OF SUNRISE, BROWARD COUNTY, FLORIDA
SECTION 19, TOWNSHIP 49 SOUTH, RANGE 41 EAST

LEGAL DESCRIPTION: (CONTINUED)

THENCE N.06'54'05"W., A DISTANCE OF 10.00 FEET, TO A POINT ON A LINE 10.00 FEET NORTH OF AND PARALLEL WITH SAID MOST SOUTHERLY LINE;

THENCE S.83°05'55"W., ALONG SAID PARALLEL LINE A DISTANCE OF 91.73 FEET;

THENCE N.06"54'05"W., A DISTANCE OF 227.64 FEET, TO A POINT OF CURVATURE OF A TANGENT CURVE CONCAVE TO THE EAST;

THENCE NORTHERLY AND NORTHEASTERLY ALONG THE ARC OF SAID CURVE TO THE RIGHT, HAVING A CENTRAL ANGLE OF 35°00'00" AND A RADIUS OF 148.00 FEET, FOR AN ARC DISTANCE OF 90.41 FEET, TO A POINT OF TANGENCY;

THENCE N.28°05'55"E., ALONG A LINE TANGENT TO THE LAST DESCRIBED CURVE, A DISTANCE OF 128.01 FEET, TO A POINT OF CURVATURE OF A TANGENT CURVE CONCAVE TO THE WEST;

THENCE NORTHEASTERLY AND NORTHERLY ALONG THE ARC OF SAID CURVE TO THE LEFT, HAVING A CENTRAL ANGLE OF 34"18"30" AND A RADIUS OF 202.00 FEET, FOR AN ARC DISTANCE OF 120.96 FEET, TO A POINT ON THE ARC OF A NON-TANGENT CURVE, BEING CONCAVE TO THE SOUTHEAST, SAID CURVE BEING 15.00 FEET SOUTH OF AND CONCENTRIC WITH THE SOUTH RIGHT-OF-WAY LINE OF WEST OAKLAND PARK BOULEVARD, A RADIAL LINE OF SAID CURVE THROUGH SAID POINT HAVING A BEARING OF N.15"02"58"W.;

THENCE ALONG THE ARC OF SAID CONCENTRIC CURVE TO THE LEFT HAVING A CENTRAL ANGLE OF 0019'24" AND A RADIUS OF 1795.00 FEET, FOR AN ARC DISTANCE OF 10.13 FEET, TO A POINT ON THE ARC OF A NON-TANGENT CURVE CONCAVE TO THE WEST, A RADIAL LINE OF SAID CURVE THROUGH SAID POINT HAVING A BEARING OF N.84'15'48"E.;

THENCE SOUTHERLY AND SOUTHWESTERLY ALONG THE ARC OF SAID CURVE TO THE RIGHT, HAVING A CENTRAL ANGLE OF 33'50'07" AND A RADIUS OF 192.00 FEET, FOR AN ARC DISTANCE OF 113.38 FEET, TO A POINT OF TANGENCY;

THENCE S.28°05'55"W., ALONG A LINE TANGENT TO THE LAST DESCRIBED CURVE, A DISTANCE OF 128.01 FEET, TO THE TO A POINT OF CURVATURE OF A TANGENT CURVE CONCAVE TO THE EAST;

THENCE SOUTHWESTERLY AND SOUTHERLY ALONG THE ARC OF SAID CURVE TO THE LEFT, HAVING A CENTRAL ANGLE OF 35'00'00" AND A RADIUS OF 158.00 FEET, FOR AN ARC DISTANCE OF 96.52 FEET, TO A POINT OF TANGENCY;

THENCE S.06°54'05"E., ALONG A LINE TANGENT TO THE LAST DESCRIBED CURVE, A DISTANCE OF 227.64 FEET, TO A POINT ON A LINE 10.00 FEET NORTH OF AND PARALLEL WITH SAID MOST SOUTHERLY LINE;

THENCE S.83°05'55"W., ALONG SAID PARALLEL LINE A DISTANCE OF 68.27 FEET, TO A POINT ON A LINE 10.00 FEET EAST OF AND PARALLEL WITH THE EAST RIGHT-OF-WAY LINE OF SAID JOSHLEE BOULEVARD;

THENCE S.46"14'53"E., ALONG SAID PARALLEL LINE, A DISTANCE OF 4.73 FEET, TO A POINT OF CURVATURE OF A TANGENT CURVE CONCAVE TO THE SOUTHWEST;

THENCE SOUTHEASTERLY ALONG THE ARC OF SAID CURVE TO THE RIGHT, HAVING A CENTRAL ANGLE OF 00°32'06" AND A RADIUS OF 874.56 FEET, FOR AN ARC DISTANCE OF 8.17 FEET, TO THE POINT OF BEGINNING.

SAID EASEMENT SITUATE AND BEING WITHIN THE CITY OF SUNRISE, BROWARD COUNTY, FLORIDA, CONTAINING 7,322 SQUARE FEET, MORE OR LESS.

STONER & ASSOCIATES, INC.

SURVEYORS - MAPPERS Florida Licensed Surveying and Mapping Business No. 6633 Exhibit 2 Page 5 of 7

Tel. (954) 585-0997 Fax (954) 585-3927

4341 S.W. 62nd Avenue Davie, Florida 33314

EXHIBIT "A"

# NOTES 10-FOOT WIDE UTILITY EASEMENT VACATION SUNDISE MUNICIPAL COMPLEX

SUNRISE MUNICIPAL COMPLEX
CITY OF SUNRISE, BROWARD COUNTY, FLORIDA
SECTION 19, TOWNSHIP 49 SOUTH, RANGE 41 EAST

### NOTES:

- THE PROPERTY SHOWN HEREON WAS NOT ABSTRACTED FOR OWNERSHIP, RIGHTS—OF—WAY, EASEMENTS OR OTHER MATTERS OF RECORD.
- 2. THIS SKETCH AND DESCRIPTION IS "NOT VALID" WITHOUT THE SIGNATURE AND ORIGINAL SEAL OF FLORIDA LICENSED SURVEYOR AND MAPPER.
- 3. THIS SKETCH DOES NOT REPRESENT A FIELD SURVEY. (THIS IS NOT A SURVEY).
- 4. THE BEARINGS SHOWN HEREON ARE BASED ON N.01°26'06"W. ALONG THE EAST LINE OF THE SOUTH ONE—HALF (S. 1/2) OF SECTION 19, TOWNSHIP 49 SOUTH, RANGE 41 EAST, BROWARD COUNTY, FLORIDA, AS SHOWN ON THE STONER / KEITH RESURVEY OF A PORTION OF TOWNSHIP 47 SOUTH, RANGE 41 EAST, ALL OF THE TOWNSHIP 48 SOUTH, RANGE 41 EAST, & ALL OF TOWNSHIP 49 SOUTH, RANGE 41 EAST, RECORDED IN MISCELLANEOUS PLAT BOOK 3, PAGE 44, OF THE PUBLIC RECORDS OF BROWARD COUNTY, FLORIDA. SAID BEARING IS RELATIVE TO THE FLORIDA STATE PLANE COORDINATE SYSTEM, EAST ZONE.
- 5. SEE SHEETS 4 AND 5 OF 5 FOR A GRAPHIC DEPICTION (SKETCH) OF THE EASEMENT TO BE VACATED DESCRIBED HEREON.

Exhibit 2 Page 6 of 7

4341 S.W. 62nd Avenue Davie, Florida 33314

SURVEYORS - MAPPERS Florida Licensed Surveying and Mapping Business No. 6633

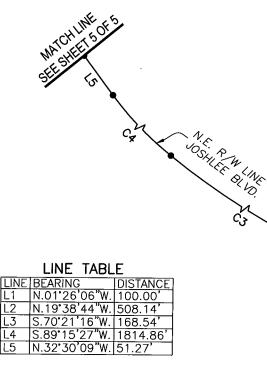
Tel. (954) 585-0997 Fax (954) 585-3927



10-FOOT WIDE UTILITY EASEMENT VACATION SUNRISE MUNICIPAL COMPLEX CITY OF SUNRISE, BROWARD COUNTY, FLORIDA

SECTION 19, TOWNSHIP 49 SOUTH, RANGÉ 41 EAST

4



### CURVE TABLE

			DELTA ANGLE
C1 C2	1000.00'		18°12'47"
C2	260.00°		18'54'11"
C3 C4	760.00	381.50'	28'45'40"
C4	340.02	174.94'	29°28'45"
C5	864.56	207.41	13'44'44"

### LEGEND:

BROWARD COUNTY RECORDS

. CENTERLINE CURVE NUMBER 1 LINE NUMBER 1 LICENSED BUSINESS P.B. . PLAT BOOK

PG. PAGE

POINT OF BEGINNING POINT OF COMMENCEMENT RIGHT OF WAY P.O.B.P.O.C.

... BREAK IN LINE SCALE

UTILITY EASEMENT Ú.E. ... ARC LENGTH .... CENTRAL ANGLE .... RADIUS

NOTE:

DESCRIPTION OF THE SKETCH GRAPHICALLY

SHOWN HEREON.

SEE SHEET 1 AND 2 OF 5 FOR THE LEGAL

SKETCH NO. SHEET 4 OF 5

S. LINE OF PARCEL A, "26 ACRES" & N. R/W LINE

L3

P.O.C.

S.E. CORNER OF THE S. 1/2 OF SECTION 19-49-41

C2

19-8904 ESMT VAC

STONER & ASSOCIATES, INC. SURVEYORS - MAPPERS

Florida Licensed Surveying and Mapping Business No. 6633

Exhibit 2 Page 7 of 7

Tel. (954) 585-0997 Fax (954) 585-3927


OF THE SKETCH GRAPHICALLY

19-8904 ESMT VAC

SKETCH NO.

SHOWN HEREON.

SHEET 5 OF 5



C6

<u>C7</u>

<u>C8</u>

C9

C10

C11

11

LB

PG.

P.B. .

P.O.B.

LEGEND:

B.C.R. . . .

LICENSED BUSINESS

POINT OF BEGINNING

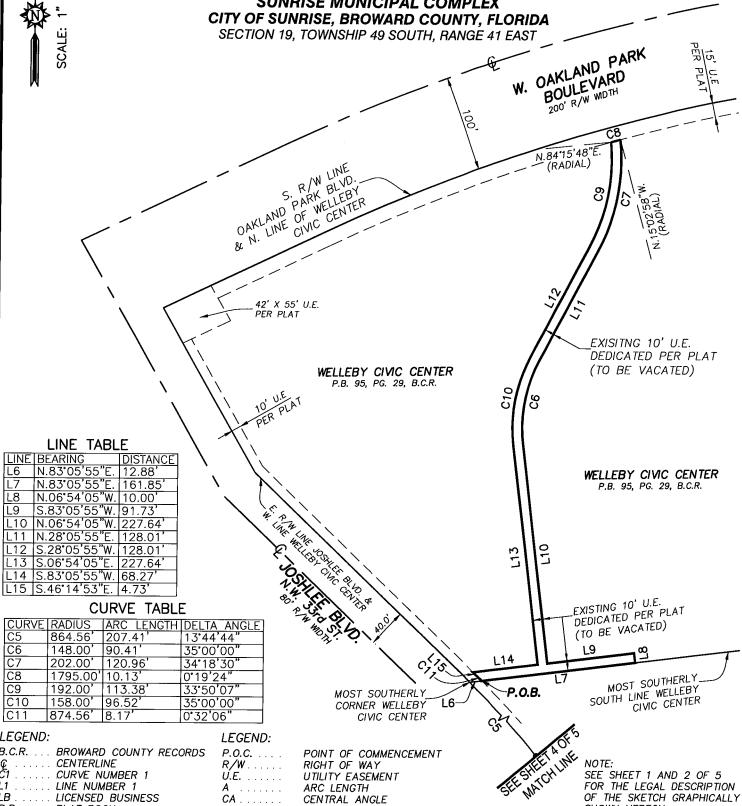
PLAT BOOK

PAGE

4341 S.W. 62nd Avenue

## EXHIBIT "A" SKETCH OF LEGAL DESCRIPTION 10-FOOT WIDE UTILITY EASEMENT VACATION

SUNRISE MUNICIPAL COMPLEX CITY OF SUNRISE, BROWARD COUNTY, FLORIDA



Ú.E. . . . . . .

*CA* . . . . . . .

R . . . . . . .

UTILITY EASEMENT

BREAK IN LINE SCALE

CENTRAL ANGLE

ARC LENGTH

RADIUS