PURCHASE AND SALE AGREEMENT

This PURCHASE AND SALE AGREEMENT ("Agreement") between Broward County, a political subdivision of the State of Florida ("County" or "Seller"), whose address is 115 South Andrews Avenue, Fort Lauderdale, Florida 33301, and Anthony Rockeyez, a Macried man ("Purchaser"), whose address is 7928 N W 38TF CT DAVIE, Florida 33024, is entered into and effective as of the date this Agreement is fully executed by the Parties ("Effective Date"). The Seller and the Purchaser are hereinafter referred to collectively as the "Parties," and individually referred to as a "Party."

RECITALS

- A. The Seller is the owner of the Property, as defined in Section 1, located at NW 38th Street in Davie, Florida 33024.
- B. The Seller desires to sell, and the Purchaser desires to purchase the Property in accordance with the terms of this Agreement.

NOW, THEREFORE, for good and valuable consideration, the receipt and sufficiency of which are hereby acknowledged, the Parties agree to the following terms and conditions:

AGREEMENT

1. Purchase and Sale of Property Subject to and in accordance with the terms of this Agreement, the Seller agrees to sell, assign, and convey to the Purchaser, and the Purchaser agrees to purchase and assume from the Seller, the following property (collectively, the "Property"): All of the Seller's rights, title, and interest, if any, in and to that certain parcel of land located in the County of Broward, and State of Florida, as more particularly described in Exhibit A, attached to and made a part of this Agreement, which consists of approximately 4,949 gross square feet of residentially zoned land.

2. Purchase Price

- 2.1 The total purchase price to be paid by the Purchaser to the Seller for the Property is Eight Thousand AND 00/100 DOLLARS (
 \$8,000.00
)
 (the "Purchase Price").
- 2.2 The Purchase Price for the Property (exclusive of closing adjustments, costs, and expenses as provided by this Agreement) shall be payable in immediately available funds and shall be delivered to the Seller at the Closing.

3. Closing

3.1 Time and Place. The Closing shall occur on or before sixty (60) days after the Effective Date, unless extended pursuant to the terms of this Agreement or by mutual consent of the Parties (the "Closing Date"). The Broward County Administrator

is authorized to act on the County's behalf to extend the Closing Date. The Closing shall be held at 115 South Andrews Avenue, Fort Lauderdale, Florida 33301, or at such other place as designated by the County's Real Property Section.

- 3.2 Closing Expenses At or before the Closing:
 - a) The Purchaser shall pay (i) all the documentary tax and surtax stamps due on the deed(s) of conveyance; (ii) the cost of recording the conveyance documents from the Seller; (iii) the cost of recording any corrective instruments that may be necessary to assure good and marketable title; (iv) the cost of recording the purchase money mortgage, if applicable; and (v) all other costs associated with the Closing, including, without limitation, any cost of broker's commission, title searches, title commitments, title policies, surveys, investigations, tests, and closing costs of the title company handling the Closing.
 - b) The payment of documentary tax and surtax stamps and all costs relating to the recording of conveyance documents, any corrective instruments, and purchase money mortgages shall be made via cashier's check or United States Postal Service money order.
 - c) The Seller shall not be responsible for any costs associated with the Closing, except as provided in Section 3.2(d).
 - d) Each Party shall bear the fees for its own attorneys and consultants in connection with the Closing.
- 3.3 <u>Delivery by the Seller At the Closing</u>, the Seller shall execute and/or deliver (as applicable) to the Purchaser the following:
 - a) A Quitclaim Deed conveying the Property, in the form attached to this Agreement as Exhibit B ("Quitclaim Deed");
 - b) Appropriate evidence of the Seller's existence and authority to sell and convey the Property;
 - c) Possession of the Property by the Purchaser; and
 - d) Keys to all locks located on the Property, to the extent in the Seller's possession or control.
- 3.4 <u>Delivery by the Purchaser</u> At the Closing, the Purchaser shall execute and/or deliver (as applicable) to the Seller the following:
 - a) The Purchase Price, as described in Section 2.2, by bank wire transfer of immediately available funds to the Seller's Account; and
 - b) Appropriate evidence of the Purchaser's existence and authority to purchase the Property (if the Purchaser is an entity).

- 3.5 Execution and Delivery of Closing Statement At the Closing, in addition to any other documents required to be executed and delivered in counterparts by both Parties, the Seller and the Purchaser shall execute and deliver to each other separate closing statements accounting for the sums adjusted or disbursed at the Closing.
- 3.6 <u>Warranty</u> The Purchaser's acceptance of the Quitclaim Deed at the Closing shall discharge all of the Seller's obligations under this Agreement. There is no representation, warranty, or agreement (express or implied) of the Seller that shall survive the Closing, except for those that expressly survive the termination of this Agreement.

3.7 Prorations and Adjustments

- a) Except as otherwise set forth herein, the following items shall be prorated, credited, debited, and adjusted between the Seller and the Purchaser as of 12:01 A.M. (Eastern Time) on the Closing Date:
 - 1. Real estate and personal property taxes (at the maximum discounted value) affecting, or related to, the Property shall be prorated based on the most recent prior tax bill; and
 - 2. Water, sewer, electricity, gas, trash collection, and other utilities shall be determined by meter readings taken by the utilities as close to the Closing Date as shall be practicable, and the charges so determined shall be paid by the Seller by prompt remittance or deduction from any deposits made by the Seller. The Seller shall be entitled to the refund of any balance of said accounts and of all deposits made with respect to any such utilities or services, and the Purchaser shall place its own deposits with the utility or service providers.
- b) For the purposes of calculating prorations, the Purchaser shall be deemed to be in title to the Property, and therefore entitled to the income and responsible for the expenses, for the entire day in which the Closing occurs.
- c) All prorations shall be done on the basis of the actual number of days of ownership of the Property by the Seller and the Purchaser relative to the applicable period.
- **4. Survey** The Purchaser may order a survey of the Property, at its sole cost and expense.

5. Title Evidence

5.1 The Purchaser may, at its sole cost and expense, obtain a title examination of the Property and/or purchase title insurance from any title company in the

amount of the Purchase Price. Notwithstanding the preceding provision, the Seller shall not be obligated to (i) provide the Purchaser with any evidence of title for the Property; (ii) cure or remove any title matters or exceptions to title relating to the Property; and (iii) execute or deliver any Vendor's Affidavit or Owner's Title Affidavit.

5.2 At the Closing, the Seller shall convey to the Purchaser title to the Property, subject to (i) any mortgages, deeds of trust, tax liens, judgments, mechanics' liens, or other monetary encumbrances against the Property; (ii) all easements, covenants, restrictions, declarations, or agreements of record; (iii) all zoning rules, regulations, ordinances, and other prohibitions imposed by any governmental authority with jurisdiction over the Property; (iv) real estate taxes for this current year and all subsequent years; and (v) any other matters that would be disclosed upon a visual inspection of the Property ("Acceptable Title"). The Purchaser shall not have the right to terminate this Agreement if the Seller is able to provide the Acceptable Title at the Closing.

6. Acceptance of State and Municipal Department Violations and Orders

The Purchaser accepts the Property subject to all notes or notices of violations, known or unknown, of law or local ordinances, orders, or requirements noted in or issued by any governmental department having authority as to lands, housing, buildings, fire, and health and labor conditions affecting the Property. This provision shall survive the Closing.

7. Personal Property

The Purchaser accepts the personal property, located at the Property, in its "as-is" condition, without representation as to quantity, quality, or any other matter.

8. Inspections and Investigations

- 8.1 For a period of fifteen (15) business days after the Effective Date ("Due Diligence Period"), the Purchaser, at its sole cost and expense, shall have the right to have its employees, agents, contractors, or subcontractors ("Consultants") perform inspections, investigations, and studies of the Property ("Inspections") upon providing the Seller with written notice at least twenty-four (24) hours before entering the Property. The Purchaser and its Consultants shall not perform any invasive testing on the Property without obtaining the Seller's prior written consent, which consent will be given in the Seller's sole discretion. Notwithstanding the preceding provisions, this Agreement is not contingent on the Inspections, and the Purchaser shall not have the right to terminate this Agreement as a result of the Inspections.
- 8.2 Prior to any Inspections, the Purchaser shall deliver a certificate of insurance to the Seller evidencing that the Purchaser and its Consultants maintain, throughout the pendency of this Agreement, liability insurance naming the Seller

as an additional insured and in the form, substance, and amount(s) that are acceptable to the Broward County Risk Management Division.

8.3 In conducting the Inspections, the Purchaser and its Consultants shall conduct all operations on the Property in a reasonable manner and shall not unreasonably interfere with the Seller's operation of the Property. The Purchaser shall not engage in any activity resulting in a mechanic's lien against the Property. The Purchaser shall indemnify, defend, and hold the Seller harmless against (i) any liens from a provider of work, labor, material, or services claiming by, through, or under the Purchaser as a result of the Inspections; and (ii) any property damage, bodily injury, or death resulting from the Purchaser's exercise of its rights under this Agreement, including, without limitation, the performance of the Inspections. This obligation of the Purchaser shall survive the Closing or sooner termination of this Agreement.

9. Condemnation

- 9.1 If, prior to the Closing, any portion of the Property is subject to a bona fide threat of condemnation by a governmental authority or entity having the power of eminent domain, or is taken by eminent domain or condemnation, or sale in lieu thereof ("Condemnation"), then the Seller shall promptly provide the Purchaser with written notice ("Condemnation Notice") describing such Condemnation and, if available, identifying the proceeds awarded, or to be awarded, as a result of the Condemnation ("Condemnation Award"). In the event that the Purchaser receives a Condemnation Notice, all of the deadlines and time periods specified in this Agreement, including the Closing Date, shall automatically be extended for an additional thirty (30) days.
- 9.2 No later than ten (10) days after receiving a Condemnation Notice, the Purchaser shall give the Seller written notice electing one of the following options:
 - a) Termination of this Agreement, whereupon neither Party shall have any further rights or obligations under this Agreement, except for those that expressly survive the termination of this Agreement; or
 - b) Proceed with the Closing on the extended Closing Date, as described in Section 9.1. In such an event, the Seller shall (i) reduce the Purchase Price by the amount of the Condemnation Award that the Seller received before the Closing Date, and (ii) assign to the Purchaser the Seller's rights, title, and interest in and to any Condemnation Award that the Seller has not received before the Closing Date.

10. Casualty

10.1 If, before the Closing, the Property is damaged by fire, storm, accident, or any other casualty or cause beyond the reasonable control of the Parties

("Casualty"), either Party may terminate this Agreement upon providing written notice to the other Party no later than ten (10) days after the Casualty.

- 10.2 In the event that this Agreement is terminated under Section 10.1, neither Party shall have any further rights or obligations under this Agreement, except for those that expressly survive the termination of this Agreement.
- 10.3 If neither Party exercises its right to terminate the Agreement in accordance with Section 10.1, the Parties shall proceed to the Closing without any adjustment of the Purchase Price.

11. Tropical Storm or Hurricane Watch/Warning

If Broward County, Florida ("County"), is under a tropical storm or hurricane watch or warning at any time within five (5) days before the Closing Date, the Seller shall be entitled to delay the Closing for up to five (5) business days after the County is no longer under a tropical storm or hurricane watch or warning. If the tropical storm or hurricane damages the Property during such time, the Parties shall proceed pursuant to Section 10 above.

12. Events of Default

- <u>12.1 Purchaser's Default</u> A "Purchaser's Default" shall mean that the Purchaser breached its representations, warranties, covenants, or agreements under this Agreement, or failed or is unable to consummate the purchase of the Property by the Closing Date. The Seller may, no later than ten (10) days after receiving actual knowledge of the Purchaser's Default, give the Purchaser written notice electing one of the following options:
 - a) Waive the Purchaser's Default and proceed to the Closing without any adjustment of the Purchase Price;
 - b) Institute a judicial action to enforce the Seller's rights or obtain remedies under this Agreement. In such event, the Purchaser shall pay the Seller for the reasonable attorneys' fees, court costs, and expenses incurred by the Seller; or
 - c) Terminate this Agreement, whereupon neither Party shall have any further rights or obligations under this Agreement, except for those that expressly survive the termination of this Agreement.
- 12.2 Seller's Default A "Seller's Default" shall mean that the Seller breached its representations, warranties, covenants, or agreements under this Agreement, or failed or is unable to consummate the sale of the Property by the Closing Date. The Purchaser may, no later than ten (10) days after receiving actual knowledge of the Seller's Default, give the Seller written notice electing one of the following options:

- a) Waive the Seller's Default and proceed to the Closing without any adjustment to the Purchase Price; or
- b) Terminate this Agreement, whereupon neither Party shall have any further rights or obligations under this Agreement, except for those that expressly survive the termination of this Agreement.

13. Disclaimers

IT IS UNDERSTOOD AND AGREED THAT THE SELLER IS NOT MAKING AND HAS NOT AT ANY TIME MADE ANY WARRANTIES OR REPRESENTATIONS OF ANY KIND OR CHARACTER, EXPRESS OR IMPLIED, WITH RESPECT TO THE PROPERTY, INCLUDING, BUT NOT LIMITED TO, ANY WARRANTIES OR REPRESENTATIONS AS TO HABITABILITY, MERCHANTABILITY, FITNESS FOR A PARTICULAR PURPOSE, TITLE, ZONING, TAX CONSEQUENCES, LATENT OR PATENT PHYSICAL OR ENVIRONMENTAL CONDITION, UTILITIES, OPERATING HISTORY OR PROJECTIONS, VALUATION, GOVERNMENTAL APPROVALS, THE COMPLIANCE OF THE PROPERTY WITH GOVERNMENTAL LAWS (INCLUDING, WITHOUT LIMITATION, ACCESSIBILITY FOR HANDICAPPED PERSONS), THE TRUTH, ACCURACY, OR COMPLETENESS OF ANY PROPERTY DOCUMENTS OR ANY OTHER INFORMATION PROVIDED BY OR ON BEHALF OF THE SELLER TO THE PURCHASER, OR ANY OTHER MATTER OR THING REGARDING THE PROPERTY. THE PURCHASER ACKNOWLEDGES AND AGREES THAT THE SELLER SHALL SELL AND TRANSFER TO THE PURCHASER, AND THE PURCHASER SHALL ACCEPT, THE PROPERTY "AS IS, WHERE IS, WITH ALL FAULTS" AT THE CLOSING, EXCEPT TO THE EXTENT EXPRESSLY PROVIDED OTHERWISE IN THIS AGREEMENT. THE PURCHASER HAS NOT RELIED AND WILL NOT RELY ON, AND THE SELLER IS NOT LIABLE FOR OR BOUND BY, ANY **EXPRESS** OR IMPLIED WARRANTIES, GUARANTIES, STATEMENTS. REPRESENTATIONS, OR INFORMATION PERTAINING TO THE PROPERTY OR RELATING THERETO (INCLUDING, WITHOUT LIMITATION, PROPERTY INFORMATION PACKAGES DISTRIBUTED WITH RESPECT TO THE PROPERTY) MADE OR FURNISHED BY THE SELLER OR ANY REAL ESTATE BROKER, EMPLOYEE, OR AGENT REPRESENTING OR PURPORTING TO REPRESENT THE SELLER. TO WHOMEVER MADE OR GIVEN, DIRECTLY OR INDIRECTLY. ORALLY OR IN WRITING, UNLESS SPECIFICALLY SET FORTH IN THIS AGREEMENT. THE PURCHASER REPRESENTS TO THE SELLER THAT THE PURCHASER HAS CONDUCTED, OR WILL CONDUCT PRIOR TO CLOSING, SUCH INVESTIGATIONS OF THE PROPERTY, INCLUDING, BUT NOT LIMITED TO, THE PHYSICAL AND ENVIRONMENTAL CONDITIONS THEREOF, AS THE PURCHASER DEEMS NECESSARY TO SATISFY ITSELF AS TO THE CONDITION OF THE PROPERTY AND THE EXISTENCE OR NONEXISTENCE OR CURATIVE ACTION TO BE TAKEN WITH RESPECT TO ANY HAZARDOUS OR TOXIC SUBSTANCES ON OR DISCHARGED FROM THE PROPERTY, AND WILL RELY SOLELY UPON THE SAME AND NOT UPON ANY INFORMATION PROVIDED BY OR ON BEHALF OF THE SELLER OR THE SELLER'S AGENTS OR EMPLOYEES WITH RESPECT THERETO, OTHER THAN SUCH REPRESENTATIONS, WARRANTIES, AND COVENANTS OF THE SELLER AS ARE EXPRESSLY SET FORTH IN THIS AGREEMENT. THE PROVISIONS OF THIS SECTION 13 SHALL SURVIVE THE CLOSING.

14. Broker's Commission

- 14.1 The Seller represents and warrants to the Purchaser that no real estate brokerage commission is payable to any person or entity in connection with the transaction contemplated in this Agreement. The Seller shall have no obligation to fund or cause the funding of any commission or fee due to any broker acting on behalf of the Purchaser.
- 14.2 The Purchaser represents and warrants to the Seller that no real estate brokerage commission is payable to any person or entity in connection with the transaction contemplated in this Agreement, None. The Purchaser shall pay all real estate commissions in connection with this transaction. In addition, the Purchaser shall indemnify, defend, and hold the Seller harmless from any claim or demand for commissions made by or on behalf of any broker or agent of the Purchaser in connection with the sale and purchase of the Property.
- 14.3 The provisions of this Section 14 shall survive the Closing and the delivery of the Quitclaim Deed.

15. Miscellaneous

15.1 <u>Notices</u> For a notice to a Party to be effective under this Agreement, written notice must be sent via U.S. first-class mail, along with a contemporaneous copy via e-mail, to the addresses listed below and shall be effective upon mailing. The addresses for notice shall remain as set forth herein unless and until changed by providing notice of such change in accordance with the provisions of this Section 15.1.

Notice to Seller

County Administrator
Government Center, Room 409
115 South Andrews Avenue
Fort Lauderdale, Florida 33301
E-mail: bhenry@broward.org

With a copy to

Director of Real Estate Development Governmental Center, Room 501 115 South Andrews Avenue Fort Lauderdale, Florida 33301 E-mail: LMahoney@broward.org Notice to Purchaser Anthony Recircaguez 7928 N. W 38T COUTT DAVIE, Fl. 33024 954-559-3426 IMR 00701 @gmail com

15.2 Amendments. No modification, amendment, or alteration of the terms or conditions contained in this Agreement shall be effective unless contained in a written document prepared with the same or similar formality as this Agreement and executed by duly authorized representatives of the Settler and the Purchaser.

15.3 Assignment. The Purchaser shall not assign this Agreement without the Seller's prior written consent, which consent will be given in the Setler's sole discretion. Any purported assignment by the Purchaser in violation of this Agreement shall be voidable at the Selfer's option. The Selfer's refusal to consent to an assignment shall not entitle the Purchaser to terminate this Agreement nor give rise to any claim for damages against the Seller. Any assignment by the Purchaser, even if consented to by the Seller, shall not act to limit, reduce, or impact any of the Purchaser's obligations to perform under this Agreement. including, without limitation, its obligation to pay the Purchase Price.

15.4 Materiality and Waiver of Breach. Each requirement, duty, and obligation set forth in this Agreement was bargained for at arm's-length and is agreed to by the Parties. Each requirement, duty, and obligation set forth in this Agreement is substantial and important to the formation of this Agreement, and each is. therefore, a material term of this Agreement. Either Party's failure to enforce any provision of this Agreement shall not be deemed a waiver of such provision or a modification of this Agreement. A waiver of any breach of a provision of this Agreement shall not be deemed a waiver of any subsequent breach and shall not be construed to be a modification of the terms of this Agreement. To be effective, any waiver must be in writing signed by an authorized signatory of the Party.

15.5 Third Party Beneficiaries. Neither the Seller nor the Purchaser intends to directly or substantially benefit a third party by this Agreement. Therefore, the Parties agree that there are no third-party beneficiaries to this Agreement and that no third party shall be entitled to assert a right or claim against either of them based upon this Agreement.

15.6 Time is of the Essence. Time is of the essence throughout this Agreement. In computing time periods of less than six (6) calendar days, Saturdays, Sundays, and state or national legal holidays shall be excluded. Any time period in this Agreement, which ends on a Saturday, Sunday, or a legal holiday, shall extend to 5:00 P.M. (Eastern Time) of the next business day.

15.7 Compliance with Laws. The Seller and the Purchaser shall comply

with all applicable federal, state, and local laws, codes, ordinances, rules, and regulations when performing their respective duties, responsibilities, and obligations under this Agreement.

15.8 Severability. If any part of this Agreement is found to be invalid by a court of competent jurisdiction, that part shall be severed from this Agreement and the balance of this Agreement shall remain in full force and effect unless both the Seller and the Purchaser elect to terminate the Agreement. The election to terminate this Agreement pursuant to this Section 15.8 shall be made within seven (7) days after the court's finding becomes final.

15.9 Joint Preparation. This Agreement has been jointly prepared by the Parties, and shall not be construed more strictly against either Party.

15.10 Prior Agreements. This Agreement represents the final and complete understanding of the Parties and incorporates or supersedes all prior negotiations, correspondence, conversations, agreements, and understandings applicable to the matters contained herein. The Parties agree that there is no commitment, agreement, or understanding concerning the subject matter of this Agreement that is not contained in this written document. Accordingly, the Parties agree that no deviation from the terms hereof shall be predicated upon any prior representation or agreement, whether oral or written.

15.11 Priority of Provisions. If there is a conflict or inconsistency between any term, statement, requirement, or provision of any document or exhibit attached to, referenced by, or incorporated in this Agreement and any provision of this Agreement, the provisions contained in this Agreement shall prevail and be given effect.

15.12 Interpretation. The titles and headings contained in this Agreement are for reference purposes only and shall not in any way affect the meaning or interpretation of this Agreement. All personal pronouns used in this Agreement shall include the other gender, and the singular shall include the plural, and vice versa, unless the context otherwise requires. Terms such as "herein," "hereof," "hereunder," and "hereinafter" refer to this Agreement as a whole and not to any particular sentence, paragraph, or section where they appear, unless the context otherwise requires. Whenever reference is made to a section or article of this Agreement, such reference is to the section or article as a whole, including all of the subsections of such section, unless the reference is made to a particular subsection or subparagraph of such section or article. Any reference to "days" means calendar days, unless otherwise expressly stated.

- 15.13 Law, Jurisdiction, Venue, Waiver of Jury Trial. This Agreement shall be interpreted and construed in accordance with and governed by the laws of the State of Florida. The Parties agree and accept that jurisdiction of any controversies or legal problems arising out of this Agreement, and any action involving the enforcement or interpretation of any rights hereunder, shall be exclusively in the state courts of the Seventeenth Judicial Circuit in Broward County, Florida, and venue for litigation arising out of this Agreement shall be exclusively in such state courts, forsaking any other jurisdiction which either Party may claim by virtue of its residency or other jurisdictional device. BY ENTERING INTO THIS AGREEMENT, THE SELLER AND THE PURCHASER HEREBY EXPRESSLY WAIVE ANY RIGHTS EITHER PARTY MAY HAVE TO A TRIAL BY JURY OF ANY CIVIL LITIGATION RELATED TO THIS AGREEMENT. IF A PARTY FAILS TO WITHDRAW A REQUEST FOR A JURY TRIAL IN A LAWSUIT ARISING OUT OF THIS AGREEMENT AFTER WRITTEN NOTICE BY THE OTHER PARTY OF VIOLATION OF THIS SECTION 15.13, THE PARTY MAKING THE REQUEST FOR JURY TRIAL SHALL BE LIABLE FOR THE REASONABLE ATTORNEYS' FEES AND COSTS OF THE OTHER PARTY IN CONTESTING THE REQUEST FOR JURY TRIAL, AND SUCH AMOUNTS SHALL BE AWARDED BY THE COURT IN ADJUDICATING THE MOTION.
- 15.14 Attorneys' Fees. Each Party shall bear its own attorneys' fees in any litigation or proceeding arising under this Agreement, except as provided for in Sections 12.1(b) and 15.13.
- 15.15 Radon Gas. Radon is a naturally occurring radioactive gas that, when it has accumulated in a building in sufficient quantities, may present health risks to persons who are exposed to it over time. Levels of radon that exceed federal and state guidelines have been found in buildings in Florida. Additional information regarding radon and radon testing may be obtained from the County Public Health Unit.
- 15.16 Incorporation by Reference. Any and all Recital clauses stated above are true and correct and are incorporated in this Agreement by reference. The attached Exhibits are incorporated into and made a part of this Agreement.
- 15.17 Representation of Authority. Each individual executing this Agreement on behalf of a Party hereby represents and warrants that he or she is, on the date he or she signs this Agreement, duly authorized by all necessary and appropriate action to execute this Agreement on behalf of such Party and does so with full legal authority.
- 15.18 Counterparts. This Agreement may be executed in counterparts. Each executed counterpart will constitute an original document, and all of them, together, will constitute one and the same agreement. It shall not be necessary for every Party to sign each counterpart but only that each Party shall sign at least one such counterpart.

IN WITNESS WHEREOF, the Parties hav Agreement on the respective dates: BR COUNTY COMMISSIONERS, signing	OWARD COUNTY, through its	BOARD OF		
authorized to execute same by Board ac	tion on the day of	, 20		
(Agenda Item #)and Anthony F	Rodriguez, duly authorized to ex			
	SELLER			
ATTEST:	BROWARD COUNTY, by a its Board of County Commis	•		
Broward County Administrator, as	By:			
ex officio Clerk of the Broward County Board of County Commissioners	Mayor			
board of County Commissioners	day of	, 20		
	Approved as to form by Andrew J. Meyers Broward County Attorney G Center, Suite 423 115 South Andrews Avenue Fort Lauderdale, Florida 33 Telephone: (954) 357-7600 Telecopier: (954) 357-7641 By:	•		
	Christina A. Blythe Assistant County Attorney By:	(Date)		
	Annika E. Ashton Deputy County Attorney	(Date)		

CAB/mdw 500457 08/10/2020 Purchase and Sale Agreement

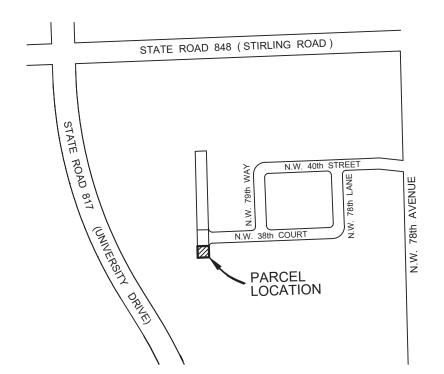
PURCHASE AND SALE AGREEMENT BETWEEN BROWARD COUNTY AND

	<u>PURCHASER</u>
WITNESSES:	Answord , a married man
Mitness 1 Signature	By: Anthony Rodriguez
Jacqueline Rodriguez Witness 1 Printed/Typed Name	22 day of Vanuary, 20 22.
Witness 2 Signature	
Jenna Rodrigue Z Witness 2 Printed/Typed Name	
STATE OF FLORIDA COUNTY OF BROWARD	
The foregoing instrument was acknowledged or online notarization, this 22 hongy Romagez, as or who has produced FCDC	d before me, by means of physical presence day of <u>January</u> , 20 <u>J</u> by by who is personally known to me as identification.
	Print Name:
	JOSE E. TORRES Notary Public - State of Florida Commission # HH 086379 My Comm. Expires Jan 28, 2025

EXHIBIT

SHEET 1 OF 3

TOWNSHIP 51 SOUTH, SECTION 03. RANGE 41 EAST





LOCATION SKETCH BROWARD COUNTY, FLORIDA NOT TO SCALE

STATE OF

I HEREBY CERTIFY THAT THIS SKETCH AND LEGAL DESCRIPTION CONSISTING OF SHEETS ONE
THROUGH THREE IS TRUE, CORRECT AND COMPLETED ON 08-27-14 AND IS DONE TO THE
BEST OF MY KNOWLEDGE AND BELIEF AND MEETS THE MINIMUM TECHNICAL STANDARDS AS
FORTH BY THE FLORIDA BOARD OF PROFESSIONAL SURVEYORS AND MARGES
5J-17, FLORIDA ADMINISTRATIVE CODE PURSITANT TO

Eric B Augusto

Digitally signed by Eric B Augusto Date: 2022.04.26 13:57:56 -04'00'

ERIC B. AUGUSTO PROFESSIONAL SURVEYOR & MAPPER NO. LS 5695 NOT VALID WITHOUT SIGNATURE AND THE ORIGINAL RAISED SEAL OF A FLORIDA LICENSED SURVEYOR AND MAPPER.

NDTE:

- BEARINGS ARE BASED ON THE WEST LINE OF SECTION 03, TOWNSHIP 51 SOUTH, RANGE 41 EAST, AS SHOWN ON THE PLAT "STIRLING MEADOWS", RECORDED IN PLAT BOOK 165, PAGE 39, OF THE PUBLIC RECORDS OF BROWARD COUNTY, FLORIDA; HAVING A BEARING OF N 01°26'34" W.
- UNDERGROUND UTILITIES AND IMPROVEMENTS WERE NOT LOCATED.
- DIMENSIONS ARE CALCULATED UNLESS OTHERWISE NOTED. 3)
- REFERENCED INSTRUMENTS ARE RECORDED IN THE PUBLIC RECORDS OF BROWARD COUNTY, FLORIDA, UNLESS INDICATED OTHERWISE.

THIS IS NOT A SURVEY,

but only a graphic depiction of the description shown hereon or attached hereto. There are no monuments set in connection with the preparation of the information shown hereon. Broward County makes no representation or guarantees as to the information shown hereon pertaining to easements, rights-of-ways, setback lines, reservations agreements, etc., nor is it the intent of this instrument to reflect all such matters. Such information should be obtained and confirmed by others through appropriate title verification.

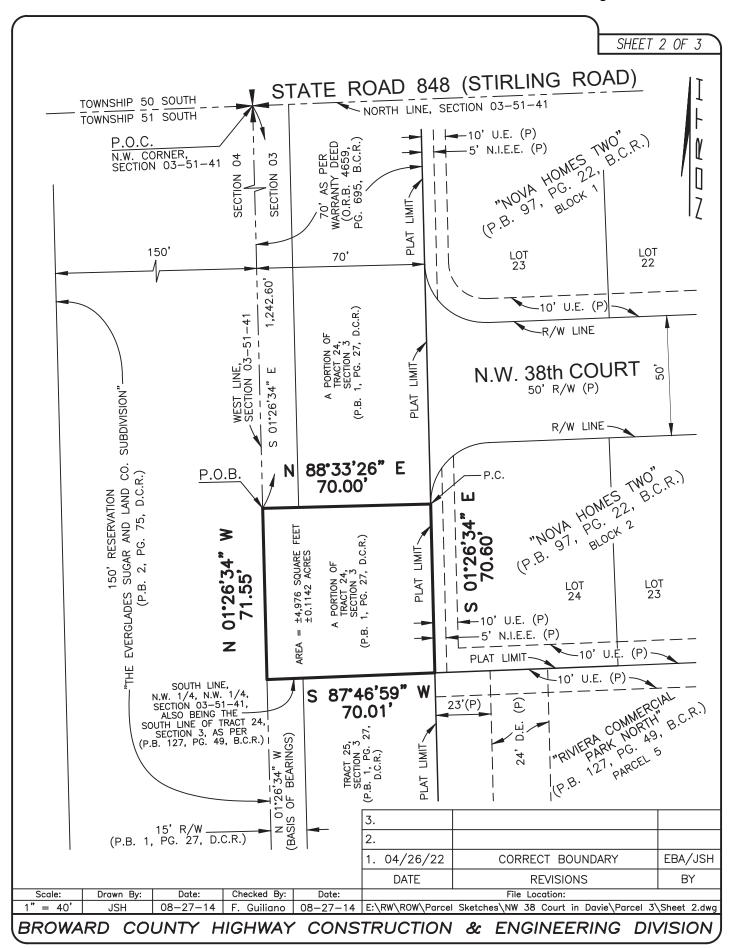
.EGEND:

P.C. = POINT OF CURVATURE B.C.R. = BROWARD COUNTY RECORDS DADE COUNTY RECORDS PG. = PAGE P.O.B. = POINT OF BEGINNING
P.O.C. = POINT OF COMMENCEMENT
P.O.T. = POINT OF TANGENCY NON-INGRESS & EGRESS EASEMENT N.I.E.E. = O.R.B. = OFFICIAL RECORDS BOOK (P) P.B. = PLAT = RIGHT-OF-WAY R/W = PLAT BOOK = UTILITY EASEMENT

2.		
1. 04/26/22	CORRECT BOUNDARY	EBA/JSH
DATE	REVISIONS	BY
	F11 1 11	

Scale:	Drawn By:	Date:	Спескеа ву:	Date:	File Location:
Not To Scale	JSH	08-27-14	F. Guiliano	08-27-14	E:\RW\ROW\Parcel Sketches\NW 38 Court in Davie\Parcel 3\Cover Sheet & Legal Description.dwg

BROWARD COUNTY HIGHWAY CONSTRUCTION & ENGINEERING DIVISION



SHEET 3 OF 3

LEGAL DESCRIPTION:

Drawn By:

Date:

Scale:

Not To Scale

A PORTION OF "A.J. BENDLE'S SUBDIVISION OF SECTIONS 3 AND 10, TOWNSHIP 51 SOUTH, RANGE 41 EAST" (PLAT BOOK 1, PAGE 27, DADE COUNTY RECORDS) IN THE NORTHWEST ONE—QUARTER OF SECTION 03, TOWNSHIP 51 SOUTH, RANGE 41 EAST, DESCRIBED IN A WARRANTY DEED RECORDED IN OFFICIAL RECORDS BOOK 4659, PAGE 695, OF THE PUBLIC RECORDS OF BROWARD COUNTY, FLORIDA, MORE PARTICULARLY DESCRIBED AS FOLLOWS:

COMMENCE AT THE NORTHWEST CORNER OF SAID SECTION 03: THENCE S 01°26'34" E, ALONG THE WEST LINE OF SAID SECTION 03, 1,242.60 FEET TO THE POINT OF BEGINNING; THENCE N 88°33'26" E, 70.00 FEET TO THE POINT OF CURVATURE OF A CURVE ON THE WEST LINE OF LOT 24, BLOCK 2, OF "NOVA HOMES TWO", AS RECORDED IN PLAT BOOK 97, PAGE 22, BROWARD COUNTY RECORDS; THENCE S 01°26'34" E, ALONG THE WEST LINE OF SAID LOT 24, 70.60 FEET TO THE NORTHWEST CORNER OF THE PLAT OF "RIVIERA COMMERCIAL PARK NORTH" AS RECORDED IN PLAT BOOK 127, PAGE 49, BROWARD COUNTY RECORDS; THENCE S 87°46'59" W ALONG THE SOUTH LINE OF THE NORTHWEST ONE-QUARTER OF THE NORTHWEST ONE-QUARTER OF SAID SECTION 03 (ALSO BEING THE SOUTH LINE OF TRACT 24, PER SAID PLAT OF "RIVIERA COMMERCIAL PARK NORTH"), 70.01 FEET TO A POINT ON THE WEST LINE OF SAID SECTION 03; THENCE N 01°26'34" W, ALONG SAID WEST LINE OF SECTION 03, 71.55 FEET TO THE POINT OF BEGINNING.

SAID LAND SITUATE, LYING, AND BEING IN THE TOWN OF DAVIE, BROWARD COUNTY, FLORIDA AND CONTAINS 4,976 SQUARE FEET (0.1142 ACRES), MORE OR LESS.

	3.		
	2.		
	1. 04/26/22	CORRECT BOUNDARY	EBA/JSH
	DATE	REVISIONS	BY
Date:		File Location:	
08-27-14	E:\RW\ROW\Parcel S	Sketches\NW 38 Court in Davie\Parcel 3\Cover Sheet & Legal	Description.dwg

BROWARD COUNTY HIGHWAY CONSTRUCTION & ENGINEERING DIVISION

Checked By:

08-27-14 F. Guiliano

EXHIBIT B

Return recorded copy to:

Broward County Real Property Section 115 South Andrews Avenue, Room 501 Fort Lauderdale, FL 33301

This document prepared by and approved as to form by: Broward County Attorney's Office 115 South Andrews Avenue, Room 423 Fort Lauderdale. FL 33301

Folio: 5141-03-01-0942

QUITCLAIM DEED

(Pursuant to Sections 125.411 and 125.35(2), Florida Statutes)

THIS	QUITCLAIM	DEED, r	nade t	:his	da	ıy of _		, 2020), by
BROWARD	COUNTY, a po	olitical su	bdivisio	n of th	ne Sta	ate of F	lorida ("Gr	antor"), w	hose
address is	Governmental	Center,	Room	423,	115	South	Andrews	Avenue,	For
Lauderdale,	Florida	33301,	and						а
		_("Grante	ee"), wh	nose ad	ddress	s is			

(The terms "Grantor" and "Grantee" as used herein shall refer to the respective parties, and the heirs, personal representatives, successors, and assigns of such parties.)

WITNESSETH:

That Grantor, for and in consideration of TEN DOLLARS (\$10.00) and other valuable considerations, the receipt whereof is hereby acknowledged, does hereby remise, release, and quitclaim unto Grantee, its successors and assigns, forever, all of Grantor's rights, title, and interest, if any, in and to the following described lands, lying and being in Broward County, Florida, to wit:

AJ BENDLES SUB SEC 3 & 10 S 1-27 D SEC 03-51-41 DESC AS: COMM AT NW COR OF SEC 03: THEN S 1242.69 S TO POB; E 70.00; S 70.38; W 70.01 TO PT ON W/L OF SEC 3; N 71.36 TO POB (the "Property").

- TO HAVE AND TO HOLD the same together with all and singular the appurtenances thereunto belonging or in anywise appertaining, and all the estate, right, title, interest, lien, equity, and claim whatsoever of the said Grantor, either in law or equity, to the only proper use, benefit, and behalf of the said Grantee forever.
- THIS CONVEYANCE IS SUBJECT TO all zoning rules, regulations, and ordinances and other prohibitions imposed by any governmental authority with jurisdiction over the Property conveyed herein; existing public purpose utility and government easements and rights of way and other matters of record; and real estate taxes for [2021] and all subsequent years.


IN WITNESS WHEREOF, Grantor has caused these presents to be executed in its name by its Board of County Commissioners acting by the Mayor or Vice-Mayor of said Board, the day and year aforesaid.

	<u>GRANTOR</u>	
ATTEST:	BROWARD COUNTY, by and its Board of County Commission	
Broward County Administrator, as	By:	
ex officio Clerk of the Broward County Board of County Commissioners	By:Mayor	
(Official Seal)	day of	_, 20
	Approved as to form by Andrew J. Meyers Broward County Attorney Governmental Center, Suite 42 115 South Andrews Avenue Fort Lauderdale, Florida 3330 Telephone: (954) 357-7600 Telecopier: (954) 357-7641	
	By: Christina A. Blythe Assistant County Attorney	(Date)
	By: Annika E. Ashton Deputy County Attorney	(Date)
REF: Approved BCCItem	No:	
Return to BC Real Property Section		

EXHIBIT

SHEET 1 OF 3

TOWNSHIP 51 SOUTH, RANGE 41 EAST SECTION 03.





LOCATION SKETCH BROWARD COUNTY, FLORIDA NOT TO SCALE

STATE OF

I HEREBY CERTIFY THAT THIS SKETCH AND LEGAL DESCRIPTION CONSISTING OF SHEETS ONE
THROUGH THREE IS TRUE, CORRECT AND COMPLETED ON 08-27-14 AND IS DONE TO THE
BEST OF MY KNOWLEDGE AND BELIEF AND MEETS THE MINIMUM TECHNICAL STANDARDS AS
FORTH BY THE FLORIDA BOARD OF PROFESSIONAL SURVEYORS AND MARRIED TO THE
SJ-17, FLORIDA ADMINISTRATIVE CODE PURSITIANT TO

Eric B Augusto

Digitally signed by Eric B Augusto Date: 2022.04.26 13:57:56 -04'00'

ERIC B. AUGUSTO PROFESSIONAL SURVEYOR & MAPPER NO. LS 5695 NOT VALID WITHOUT SIGNATURE AND THE ORIGINAL RAISED SEAL OF A FLORIDA LICENSED SURVEYOR AND MAPPER.

NDTE:

- BEARINGS ARE BASED ON THE WEST LINE OF SECTION 03, TOWNSHIP 51 SOUTH, RANGE 41 EAST, AS SHOWN ON THE PLAT "STIRLING MEADOWS", RECORDED IN PLAT BOOK 165, PAGE 39, OF THE PUBLIC RECORDS OF BROWARD COUNTY, FLORIDA; HAVING A BEARING OF N 01°26'34" W.
- UNDERGROUND UTILITIES AND IMPROVEMENTS WERE NOT LOCATED.
- DIMENSIONS ARE CALCULATED UNLESS OTHERWISE NOTED. 3)
- REFERENCED INSTRUMENTS ARE RECORDED IN THE PUBLIC RECORDS OF BROWARD COUNTY, FLORIDA, UNLESS INDICATED OTHERWISE.

THIS IS NOT A SURVEY,


but only a graphic depiction of the description shown hereon or attached hereto. There are no monuments set in connection with the preparation of the information shown hereon. Broward County makes no representation or guarantees as to the information shown hereon pertaining to easements, rights-of-ways, setback lines, reservations agreements, etc., nor is it the intent of this instrument to reflect all such matters. Such information should be obtained and confirmed by others through appropriate title verification.

.EGEND:

= POINT OF CURVATURE B.C.R. = BROWARD COUNTY RECORDS P.C. DADE COUNTY RECORDS PG. = PAGE P.O.B. = POINT OF BEGINNING NON-INGRESS & EGRESS EASEMENT N.I.E.E. =P.O.B. = POINT OF BEGINNING
P.O.C. = POINT OF COMMENCEMENT
P.O.T. = POINT OF TANGENCY O.R.B. = OFFICIAL RECORDS BOOK (P) P.B. = PLAT = RIGHT-OF-WAY R/W = PLAT BOOK = UTILITY EASEMENT

	File Leadless	
DATE	REVISIONS	BY
1. 04/26/22	CORRECT BOUNDARY	EBA/JSH
2.		

Checked By: Date: Date: Scale: Drawn By: 08-27-14 08-27-14 E:\RW\ROW\Parcel Sketches\NW 38 Court in Davie\Parcel 3\Cover Sheet & Legal Description.dwg Not To Scale JSH F. Guiliano



SHEET 3 OF 3

LEGAL DESCRIPTION:

Drawn By:

Date:

Scale:

Not To Scale

A PORTION OF "A.J. BENDLE'S SUBDIVISION OF SECTIONS 3 AND 10, TOWNSHIP 51 SOUTH, RANGE 41 EAST" (PLAT BOOK 1, PAGE 27, DADE COUNTY RECORDS) IN THE NORTHWEST ONE—QUARTER OF SECTION 03, TOWNSHIP 51 SOUTH, RANGE 41 EAST, DESCRIBED IN A WARRANTY DEED RECORDED IN OFFICIAL RECORDS BOOK 4659, PAGE 695, OF THE PUBLIC RECORDS OF BROWARD COUNTY, FLORIDA, MORE PARTICULARLY DESCRIBED AS FOLLOWS:

COMMENCE AT THE NORTHWEST CORNER OF SAID SECTION 03: THENCE S 01°26'34" E, ALONG THE WEST LINE OF SAID SECTION 03, 1,242.60 FEET TO THE POINT OF BEGINNING; THENCE N 88°33'26" E, 70.00 FEET TO THE POINT OF CURVATURE OF A CURVE ON THE WEST LINE OF LOT 24, BLOCK 2, OF "NOVA HOMES TWO", AS RECORDED IN PLAT BOOK 97, PAGE 22, BROWARD COUNTY RECORDS; THENCE S 01°26'34" E, ALONG THE WEST LINE OF SAID LOT 24, 70.60 FEET TO THE NORTHWEST CORNER OF THE PLAT OF "RIVIERA COMMERCIAL PARK NORTH" AS RECORDED IN PLAT BOOK 127, PAGE 49, BROWARD COUNTY RECORDS; THENCE S 87°46'59" W ALONG THE SOUTH LINE OF THE NORTHWEST ONE-QUARTER OF THE NORTHWEST ONE-QUARTER OF SAID SECTION 03 (ALSO BEING THE SOUTH LINE OF TRACT 24, PER SAID PLAT OF "RIVIERA COMMERCIAL PARK NORTH"), 70.01 FEET TO A POINT ON THE WEST LINE OF SAID SECTION 03; THENCE N 01°26'34" W, ALONG SAID WEST LINE OF SECTION 03, 71.55 FEET TO THE POINT OF BEGINNING.

SAID LAND SITUATE, LYING, AND BEING IN THE TOWN OF DAVIE, BROWARD COUNTY, FLORIDA AND CONTAINS 4,976 SQUARE FEET (0.1142 ACRES), MORE OR LESS.

	3.		
	2.		
	1. 04/26/22	CORRECT BOUNDARY	EBA/JSH
	DATE	REVISIONS	BY
Date:		File Location:	
08-27-14	E:\RW\ROW\Parcel S	Sketches\NW 38 Court in Davie\Parcel 3\Cover Sheet & Legal	Description.dwg

BROWARD COUNTY HIGHWAY CONSTRUCTION & ENGINEERING DIVISION

Checked By:

08-27-14 F. Guiliano