Return recorded copy to: Broward County Facilities Management Division Real Property Section 115 South Andrews Avenue, Room 501 Fort Lauderdale, FL 33301

This document prepared by and approved as to form by: Sara F. Cohen Broward County Attorney's Office 115 South Andrews Avenue, Room 423 Fort Lauderdale, FL 33301

Folio: 4842-09-00-0230

QUITCLAIM DEED

(Pursuant to Section 125.411 and Section 197.592(3), Florida Statutes)

THIS QUITCLAIM DEED, made this ____ day of _____, 2020, by **BROWARD COUNTY, a political subdivision of the State of Florida** ("Grantor"), whose address is 115 South Andrews Avenue, Fort Lauderdale, Florida 33301, and **City of Deerfield Beach, a Florida municipal corporation** ("Grantee"), whose address is 150 NE 2nd Avenue, Deerfield Beach, Florida 33441

(The terms "Grantor" and "Grantee" as used herein shall refer to the respective parties, and the heirs, personal representatives, successors, and assigns of such parties.)

WITNESSETH:

That Grantor, for and in consideration of TEN DOLLARS (\$10.00) and other valuable consideration, the receipt whereof is hereby acknowledged, does hereby remise, release, and quitclaim unto Grantee, its successors and assigns, forever, all of Grantor's rights, title, and interest, if any, in and to the following described lands, lying and being in Broward County, Florida ("Property"), to wit:

9-48-42 NE1/4 OF NE1/4 OF SW1/4 LESS P/P/A 161-49 B; being the same property conveyed to Broward County pursuant to Tax Deed 25958, dated October 28, 2014, recorded in Official Records Book 51240, Page 460 of the Public Records of Broward County, Florida.

TO HAVE AND TO HOLD the same together with all and singular the appurtenances thereunto belonging or in anywise appertaining, and all the estate, right, title, interest, lien, equity, and claim whatsoever of the said Grantor, either in law or equity, to the only proper use, benefit, and behalf of the said Grantee forever.

THIS CONVEYANCE IS SUBJECT TO all zoning rules, regulations, and ordinances and other prohibitions imposed by any governmental authority with jurisdiction over the Property conveyed herein; existing public purpose utility and government easements and rights of way and other matters of record; and real estate taxes for this year 2020 and all subsequent years. Provided, however, that such Property shall be freely alienable to Grantee without regard to third parties, and Grantor's liens of record on such Property shall not survive this conveyance of the Property to Grantee.

IN WITNESS WHEREOF, Grantor has caused these presents to be executed in its name by its Board of County Commissioners acting by the Mayor or Vice-Mayor of said Board, the day and year aforesaid.

	GRANTOR
(Official Seal) ATTEST:	BROWARD COUNTY, by and through its Board of County Commissioners
	By:
Broward County Administrator, as ex officio Clerk of the Broward County Board of County Commissioners	Mayor
	, 2020
	Approved as to form by Andrew J. Meyers Broward County Attorney Governmental Center, Suite 423 115 South Andrews Avenue Fort Lauderdale, Florida 33301 Telephone: (954) 357-7600 Telecopier: (954) 357-7641
	By: Sara F. Cohen (Date Assistant County Attorney
	By: hul Aud 1/15/2020 Annika E. Ashton (Date Deputy County Attorney
REF: Approved BCC Item N Return to BC Real Property Section	No:

INSTR # 112640550, OR BK 51240 PG 460, Page 1 of 1, Recorded 11/13/2014 at 08:25 AM, Broward County Commission, Deputy Clerk 2150

Exhibit 3 Page 3 of 5

V

Tax Deed # 25958

Property Identification # 484209-00-0230

Escheatment Tax Deed

County of Broward

State of Florida

For Official Purposes Only

COMMIS

This Tax Deed is issued pursuant to Section 197.502(8), Florida Statutes, wherein three years have passed from the day the subject land was offered for public sale and placed on the list of "lands available for taxes" in accordance with Section 197.502(7), Florida Statutes, without having been purchased. As provided in Section 197.502(8), Florida Statutes, the property has escheated to the County free and clear of any and all tax certificates, tax liens or any other liens of record, including governmental liens, which liens are deemed canceled pursuant to said statute.

Now on this **28TH DAY OF OCTOBER 2014,** the undersigned Clerk conveys to BROWARD_County through its Board of County Commissioners, whose address is:

115 S. Andrews Avenue, Fort Lauderdale, Florida 33301

together with all hereditaments, buildings, fixtures and improvements of any kind and description, the following legally described land situate in BROWARD County, Florida:

9-48-42 NE1/4 OF NE1/4 OF SW1/4 LESS P/P/A 161-49 B

Witness:

Clerk of Circuit Court or County Comptroller

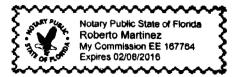
Deputy County Administrator

Deputy County Administrator Broward County, Florida

State of Florida County of Broward

On this **28TH of OCTOBER, 2014**, before me **Roberto Martinez** personally appeared Bertha Henry, County Administrator, by **Rebecca Leder**, Deputy in and for the State and this County known to me to be the person described in, and who executed the forgoing instrument, and acknowledged the execution of this instrument to be his own free act and deed for the use and purposes therein mentioned.

Witness my hand and office seal date aforesaid.



D



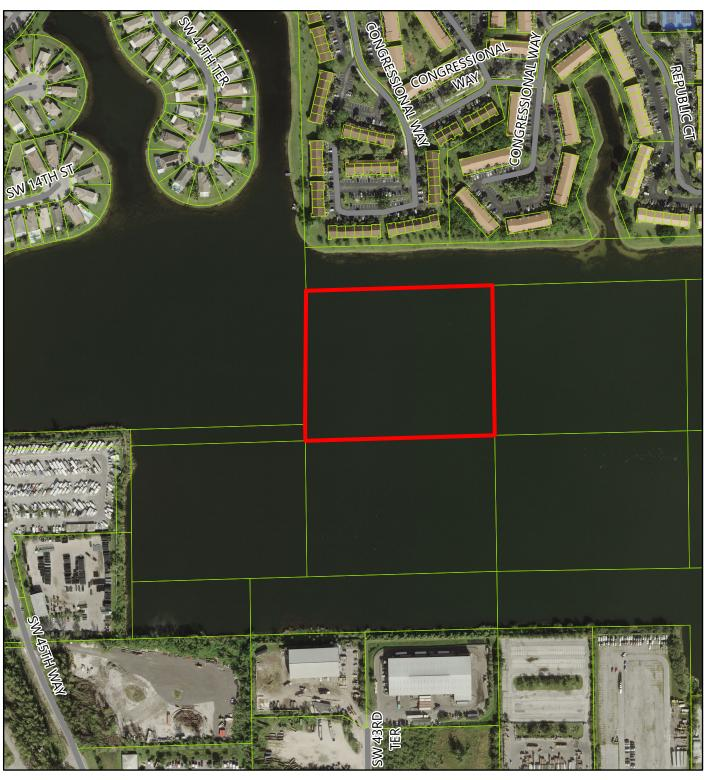
Site Address	1563 S POWERLINE ROAD, DEERFIELD BEACH FL 33442	ID#	4842 09 00 0230
	BROWARD COUNTY	Millage	1112
	BOARD OF COUNTY COMMISSIONERS	Use	95
_	115 S ANDREWS AVE RM 501-RP FORT LAUDERDALE FL 33301-1801]'	
Abbr Legal Description	9-48-42 NE1/4 OF NE1/4 OF SW1/4 LESS P/P/A 161-49 B		

The just values displayed below were set in compliance with Sec. 193.011, Fla. Stat., and include a reduction for costs of sale and other adjustments required by Sec. 193.011(8).

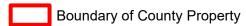
				Pro	perty Asse	ssment '	Value	es				
Year	Land		Buil Impro				st / M Valu		Assessed / SOH Value			Tax
2019	\$34,010					\$34,010			\$34,010			
2018	\$34,010					\$34,010			\$34,010			
2017	\$34,010					9	34,0°	10	\$34,010			
		201	19 Exemptio	ns	and Taxabl	e Values	s by T	axing Auth	ority			
			Cour	ity	S	School Board		Municipal		Independ		endent
Just Value	Just Value \$34,01			10		\$34	,010	\$:	\$34,010		\$34,010	
Portability			0		0		0		0		0	
Assessed/S	SOH		\$34,010		\$34,010		\$34,010		\$34,010			
Homestead	i		0		0		0		0			
Add. Home	estead	C		0	0		0		0			
Wid/Vet/Dis	S		0		0		0		0			
Senior			0				0	0				0
Exempt Ty	pe 04		\$34,010		\$34,		,010			\$34,01		34,010
Taxable				0			0		0			0
Sales History						Land Calculations						
Date	Type		Price	В	Book/Page or CIN			Price		Factor		Гуре
10/28/2014	4 TXD-T			112640		50	\$4,360		7.80			RP
11/20/1990	6 SW*	\$2	2,518,000		25723 / 436			, ,				
									+-		┢	
											_	
							1				_	
* Denotes N	/lulti-Parcel Sa	ale (See Deed)					Adj. B	ldg. S.I			
		- \										1

Special Assessments										
Fire	Garb	Light	Drain	Impr	Safe	Storm	Clean	Misc		
11			2							
Х			2							
1										

Aerial Location Map - Parcel 2 Folio Number: 484209000230



Legend





Public Works Department Facilities Management Division Real Property Section



Discalamer:
Information on this map is provided "as is". The division does not accept responsibility for damages suffered as a result of using, modifying, contributing or distributing the enclosed material.

Prepared by: Real Property Section January 24, 2020