1 **RESOLUTION NO. 2021-**2 RESOLUTION OF THE BOARD OF COUNTY COMMISSIONERS OF BROWARD COUNTY, FLORIDA, TO 3 AUTHORIZE PUBLIC HEARING TO VACATE THE 10-FOOT AND 20-FOOT UTILITY EASEMENTS LYING 4 PARCEL A OF NOVA UNIVERSITY NO. 1 (PLAT BOOK 146, PAGE 49) AND DIRECTING THE CLERK TO PUBLISH 5 NOTICE OF SUCH HEARING; VACATION PETITION NO. 2019-V-04. 6 7 WHEREAS, it has been requested that the Board of County Commissioners of 8 Broward County, Florida ("Board"), vacate, abandon, discontinue, and close the 10-foot and 20-foot utility easements lying within Parcel A of Nova University No. 1, according to the Plat thereof as recorded in Plat Book 146, Page 49 of the Public Records of Broward 10 11 County and are located at 3301 College Avenue in the Town of Davie, said lands situate, 12 being and lying in Broward County, Florida, described as follows: 13 14 Sketch and legal descriptions attached hereto and made a part hereof as 15 Exhibit A 16 17 WHEREAS, pursuant to Chapter 5, Article IX of the Broward County Code of 18 Ordinances, this Board is required to hold a Public hearing before said property may 19 be vacated, abandoned and closed, NOW, THEREFORE, 20 21 BE IT RESOLVED by the Board that a Public Hearing shall be held at 10:00 22 A.M., on Tuesday, February 23, 2021, in Room 422 of the Broward County

Governmental Center located at 115 South Andrews Avenue, Fort Lauderdale,

Florida, to consider the vacation and abandonment of this property.

23

24

BE IT FURTHER R	RESOLVED that the Clerk of th	nis Board be and is hereby
authorized and directed to p	oublish said notice of Public hear	ing in the South Florida Sun-
Sentinel newspaper at leas	t two (2) weeks prior to said date	e, inviting interested persons
to appear and be heard at t	he place and time herein specific	ed.
ADOPTED this	_ day of	_, 20

LEGAL DESCRIPTION:

EXHIBIT A

Exhibit 2 Page 3 of 9

ALL OF THAT PARTICULAR 10.00 FOOT UTILITY EASEMENT, AS SHOWN ON PARCEL "A", "NOVA UNIVERSITY NO.1", ACCORDING TO THE PLAT THEREOF, AS RECORDED IN PLAT BOOK 146, ON PAGE 49 OF THE PUBLIC RECORDS OF BROWARD COUNTY, FLORIDA BEING MORE PARTICULARLY DESCRIBED AS FOLLOWS:

COMMENCING AT THE SOUTHWEST CORNER OF SAID PARCEL "A", THENCE NORTH 88'06'37" EAST ALONG THE SOUTH LINE OF SAID PARCEL "A", A DISTANCE OF 452.49 FEET TO AN INTERSECTION WITH THE WEST LINE OF THAT PARTICULAR 20.00 FOOT UTILITY EASEMENT AS SHOWN ON SAID PARCEL "A"; THENCE ALONG SAID WEST LINE THE FOLLOWING THREE COURSES; (1) NORTH 15'34'30" EAST, A DISTANCE OF 106.24 FEET, (2) NORTH 30'05'04" EAST, A DISTANCE OF 140.31 FEET AND (3) NORTH 15'12'45" EAST, A DISTANCE OF 193.50 FEET TO THE POINT OF BEGINNING; THENCE NORTH 71'20'21" WEST, A DISTANCE OF 118.88 FEET; THENCE NORTH 07'39'19" EAST, A DISTANCE OF 133.57 FEET; THENCE NORTH 14'53'29" EAST, A DISTANCE OF 148.54 FEET; THENCE NORTH 14'41'16" EAST, A DISTANCE OF 279.03 FEET; THENCE SOUTH 75'18'44" EAST, A DISTANCE OF 10.00 FEET; THENCE SOUTH 14'41'16" WEST, A DISTANCE OF 273.79 FEET; THENCE SOUTH 78'09'27" EAST, A DISTANCE OF 97.46 FEET; THENCE SOUTH 14'53'29" WEST, A DISTANCE OF 143.17 FEET; THENCE SOUTH 07'39'19" WEST, A DISTANCE OF 124.69 FEET; THENCE SOUTH 71'20'21" EAST, A DISTANCE OF 110.41 FEET TO A POINT ON SAID WEST, INERCE ALONG SAID WEST LINE THE FOLLOWING TWO COURSES; (1) SOUTH 71'23'58" WEST, A DISTANCE OF 0.45 FEET AND (2) SOUTH 15'12'45" WEST, A DISTANCE OF 9.74 FEET TO THE POINT OF BEGINNING.



NOT TO SCALE

SAID LANDS LYING IN THE TOWN OF DAVIE, BROWARD COUNTY, FLORIDA CONTAINING 7,681 SQUARE FEET MORE OR LESS.

SURVEY NOTES:

- 1. THE LEGAL DESCRIPTION SHOWN HEREON WAS PREPARED BY THE SURVEYOR.
- 2. KEITH AND ASSOCIATES, INC. CERTIFICATE OF AUTHORIZATION NUMBER IS L.B.#6860.
- THIS SKETCH IS NOT VALID WITHOUT THE SIGNATURE AND ORIGINAL RAISED SEAL OF A FLORIDA LICENSED SURVEYOR AND MAPPER.
- 4. IT IS A VIOLATION OF THE STANDARDS OF PRACTICE, RULE 5J-17 OF THE FLORIDA ADMINISTRATIVE CODE TO ALTER THIS SKETCH AND DESCRIPTION WITHOUT THE EXPRESSED PRIOR WRITTEN CONSENT OF THE SURVEYOR.

 ADDITIONS AND DELETIONS MADE TO THE FACE OF THIS SKETCH AND DESCRIPTION WILL MAKE THIS DOCUMENT INVALID.
- 5. THIS SKETCH AND DESCRIPTION DOES NOT CONSTITUTE A BOUNDARY SURVEY.
- 6. BEARINGS SHOWN HEREON ARE BASED ON AN ASSUMED BEARING OF SOUTH 88°06'37" WEST ALONG THE SOUTH LINE OF PARCEL "A", "NOVA UNIVERSITY No.1", AS RECORDED IN PLAT BOOK 146, ON PAGE 49 OF THE PUBLIC RECORDS OF BROWARD COUNTY, FLORIDA.
- 7. LANDS SHOWN HEREON WERE NOT ABSTRACTED FOR RIGHTS OF WAY, EASEMENTS, OWNERSHIP, OR OTHER INSTRUMENTS OF RECORD.

CERTIFICATION:

I HEREBY CERTIFY THAT THE ATTACHED SKETCH & DESCRIPTION OF THE HEREON DESCRIBED PROPERTY IS DEPICTED TO THE BEST OF MY KNOWLEDGE AND BELIEF AND THE INFORMATION AS WRITTEN UNDER MY DIRECTION ON DECEMBER 18, 2017 MEETS THE STANDARDS OF PRACTICE SET FORTH BY THE FLORIDA BOARD OF PROFESSIONAL SURVEYORS AND MAPPERS IN CHAPTER 5J-17, FLORIDA ADMINISTRATIVE CODE, PURSUANT TO SECTION 472.027, FLORIDA STATUTES, SUBJECT TO THE QUALIFICATIONS NOTED HEREON.

KEITH & ASSOCIATES, INC. CONSULTING ENGINEERS

LEE POWERS

PROFESSIONAL SURVEYOR AND MAPPER

REGISTRATION No. 6805 STATE OF FLORIDA

SKETCH & DESCRIPTION

10' UTILITY EASEMENT VACATION

A PORTION OF PARCEL "A", "NOVA UNIVERSITY NO.1" P.B. 146, PG. 49, B.C.R.

TOWN OF DAVIE BROWARD COUNTY FLORIDA

S ASSOCIATES INC.

CONSUITING ENGINEERS
301 EAST ATLANTIC BOULEVARD
POMPANO BEACH, FLORIDA 33060-6643
(954) 788-3400 FAX (954) 788-3500
EMAIL: mail@keith-associates.com LB NO. 6860

SHEET 1 0F 3

DRAWNG NO. 08343.03 10' Utility Easement Vacation-SKD.dwg

 DATE
 12/18/17

 SCALE
 N/A

 FIELD BK.
 N/A

DWNG. BY_

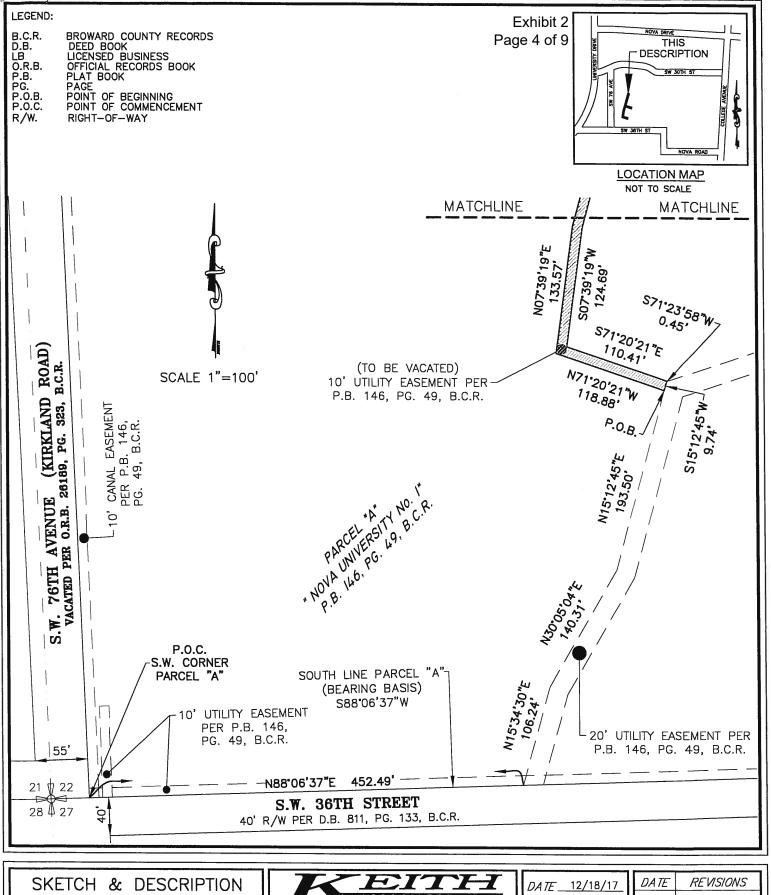
CHK. BY_

S.M.

L.P.

REVISIONS

DATE



10' UTILITY EASEMENT VACATION

A PORTION OF PARCEL "A", "NOVA UNIVERSITY NO.1" P.B. 146, PG. 49, B.C.R.

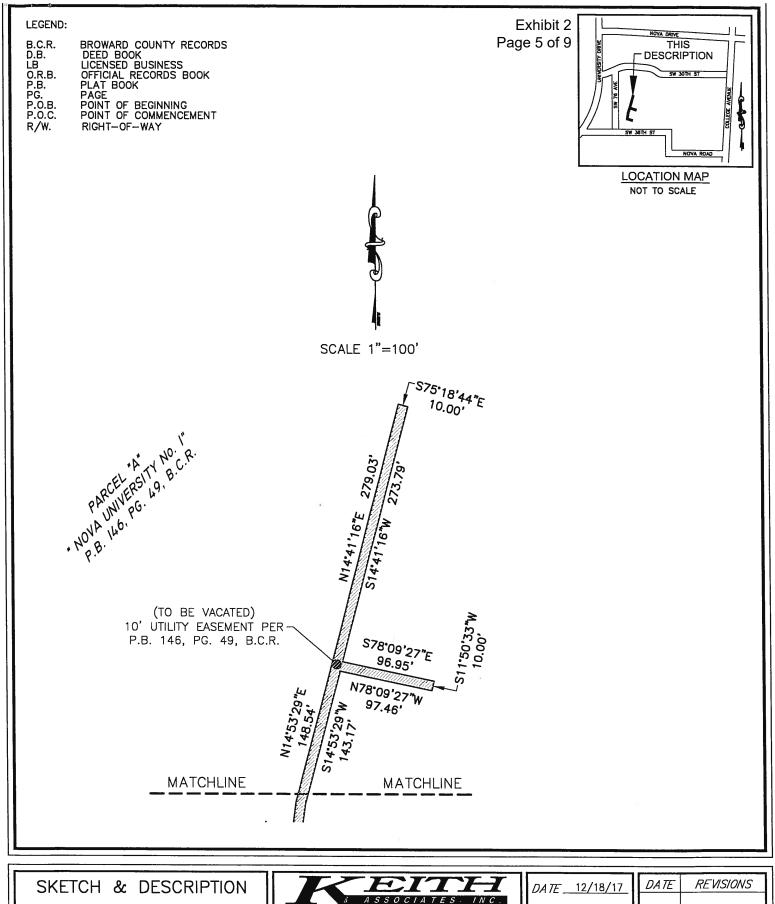
FLORIDA

TOWN	OF	DAVIE	BROWARD	COUNTY

consulting engineers 301 EAST ATLANTIC BOULEVARD POMPANO BEACH, FLORIDA 33060-6643 (954) 788-3400 FAX (954) 788-3500 EMAIL: mail@keith-associates.com LB NO. 6860

_ OF SHEET 2 DRAWING NO. 08343.03 10' Utility Easement Vacation-SKD.dwg

DATE 12/18/17	DATE	REVISIONS
SCALE AS SHOWN		
FIELD BKN/A		·
DWNG. BYS.M.		
CHK. BY L.P.		



10' UTILITY EASEMENT VACATION

A PORTION OF PARCEL "A", "NOVA UNIVERSITY NO.1" P.B. 146, PG. 49, B.C.R.

TOWN OF DAVIE BROWARD COUNTY FLORIDA

EITH
A SSOCIATES INC.
consulting engineers
ZO1 FACT ATLANTIC DOLLI CVADO

301 EAST ATLANTIC BOULEVARD POMPANO BEACH, FLORIDA 33060-6643 (954) 788-3400 FAX (954) 788-3500 EMAIL: mail@keith-associates.com LB NO. 6860

SHEET 3 OF 3 DRAWING NO. 08343.03 10' Utility Easement Vacation-SKD.dwg

DATE 12/18/17	DATE	REVISIONS
SCALE AS SHOWN		
FIELD BK. N/A		
DWNG. BY S.M.		
CHK. BYL.P.		

Page 6 of 9

LEGAL DESCRIPTION:

A PORTION OF THAT PARTICULAR 20.00 FOOT UTILITY EASEMENT, AS SHOWN ON PARCEL "A", "NOVA UNIVERSITY NO.1", ACCORDING TO THE PLAT THEREOF, AS RECORDED IN PLAT BOOK 146, ON PAGE 49 OF THE PUBLIC RECORDS OF BROWARD COUNTY, FLORIDA.

SAID PORTION BEING MORE PARTICULARLY DESCRIBED AS FOLLOWS:

COMMENCING AT THE SOUTHWEST CORNER OF SAID PARCEL "A", THENCE NORTH 88'06'37" EAST ALONG THE SOUTH LINE OF SAID PARCEL "A", A DISTANCE OF 452.49 FEET TO THE POINT OF BEGINNING; THENCE NORTH 15'34'30" EAST, A DISTANCE OF 106.24 FEET; THENCE NORTH 30'05'04" EAST, A DISTANCE OF 140.31 FEET; THENCE NORTH 15'12'45" EAST, A DISTANCE OF 203.24 FEET; THENCE NORTH 71'23'58" EAST, A DISTANCE OF 584.60 FEET; THENCE NORTH 71'38'57" EAST, A DISTANCE OF 377.11 FEET; THENCE NORTH 06'19'01" EAST, A DISTANCE OF 25.59 FEET; THENCE SOUTH 83'40'59" EAST, A DISTANCE OF 20.00 FEET; THENCE SOUTH 06'19'01" WEST, A DISTANCE OF 16.77 FEET; THENCE NORTH 72'53'25" EAST, A DISTANCE OF 283.77 FEET; THENCE SOUTH 14'56'57" WEST, A DISTANCE OF 5.51 FEET; THENCE SOUTH 15'18'15" WEST, A DISTANCE OF 18.16 FEET; THENCE SOUTH 72'53'25" WEST, A DISTANCE OF 286.24 FEET; THENCE SOUTH 71'38'57" WEST, A DISTANCE OF 383.37 FEET; THENCE SOUTH 71'23'58" WEST, A DISTANCE OF 573.88 FEET; THENCE SOUTH 15'12'45" WEST, A DISTANCE OF 195.18 FEET; THENCE SOUTH 30'05'04" WEST, A DISTANCE OF 140.37 FEET; THENCE SOUTH 15'34'30" WEST, A DISTANCE OF 97.40 FEET TO AN INTERSECTION WITH SAID SOUTH LINE; THENCE SOUTH 88'06'37" WEST ALONG SAID SOUTH LINE, A DISTANCE OF 20.97 FEET TO THE POINT OF BEGINNING.

SAID LANDS LYING IN THE TOWN OF DAVIE, BROWARD COUNTY, FLORIDA CONTAINING 34,358 SQUARE FEET MORE OR LESS.

SURVEY NOTES:

- 1. THE LEGAL DESCRIPTION SHOWN HEREON WAS PREPARED BY THE SURVEYOR.
- 2. KEITH AND ASSOCIATES, INC. CERTIFICATE OF AUTHORIZATION NUMBER IS L.B.#6860.
- THIS SKETCH IS NOT VALID WITHOUT THE SIGNATURE AND ORIGINAL RAISED SEAL OF A FLORIDA LICENSED SURVEYOR AND MAPPER.
- 4. IT IS A VIOLATION OF THE STANDARDS OF PRACTICE, RULE 5J-17 OF THE FLORIDA ADMINISTRATIVE CODE TO ALTER THIS SKETCH AND DESCRIPTION WITHOUT THE EXPRESSED PRIOR WRITTEN CONSENT OF THE SURVEYOR.

 ADDITIONS AND DELETIONS MADE TO THE FACE OF THIS SKETCH AND DESCRIPTION WILL MAKE THIS DOCUMENT INVALID.
- 5. THIS SKETCH AND DESCRIPTION DOES NOT CONSTITUTE A BOUNDARY SURVEY.
- 6. BEARINGS SHOWN HEREON ARE BASED ON AN ASSUMED BEARING OF SOUTH 88°06'37" WEST ALONG THE SOUTH LINE OF PARCEL "A", "NOVA UNIVERSITY No.1", AS RECORDED IN PLAT BOOK 146, ON PAGE 49 OF THE PUBLIC RECORDS OF BROWARD COUNTY, FLORIDA.
- 7. LANDS SHOWN HEREON WERE NOT ABSTRACTED FOR RIGHTS OF WAY, EASEMENTS, OWNERSHIP, OR OTHER INSTRUMENTS OF RECORD.

CERTIFICATION:

I HEREBY CERTIFY THAT THE ATTACHED SKETCH & DESCRIPTION OF THE HEREON DESCRIBED PROPERTY IS DEPICTED TO THE BEST OF MY KNOWLEDGE AND BELIEF AND THE INFORMATION AS WRITTEN UNDER MY DIRECTION ON MARCH 8, 2016 MEETS THE STANDARDS OF PRACTICE SET FORTH BY THE FLORIDA BOARD OF PROFESSIONAL SURVEYORS AND MAPPERS IN CHAPTER 5J-17, FLORIDA ADMINISTRATIVE CODE, PURSUANT TO SECTION 472.027, FLORIDA STATUTES, SUBJECT TO THE QUALIFICATIONS NOTED HEREON.

KEITH & ASSOCIATES, INC. CONSULTING ENGINEERS

LEE POWERS
PROFESSIONAL SURVEYOR AND MAPPER
REGISTRATION No. 6805
STATE OF FLORIDA

SKETCH & DESCRIPTION

20' UTILITY EASEMENT VACATION

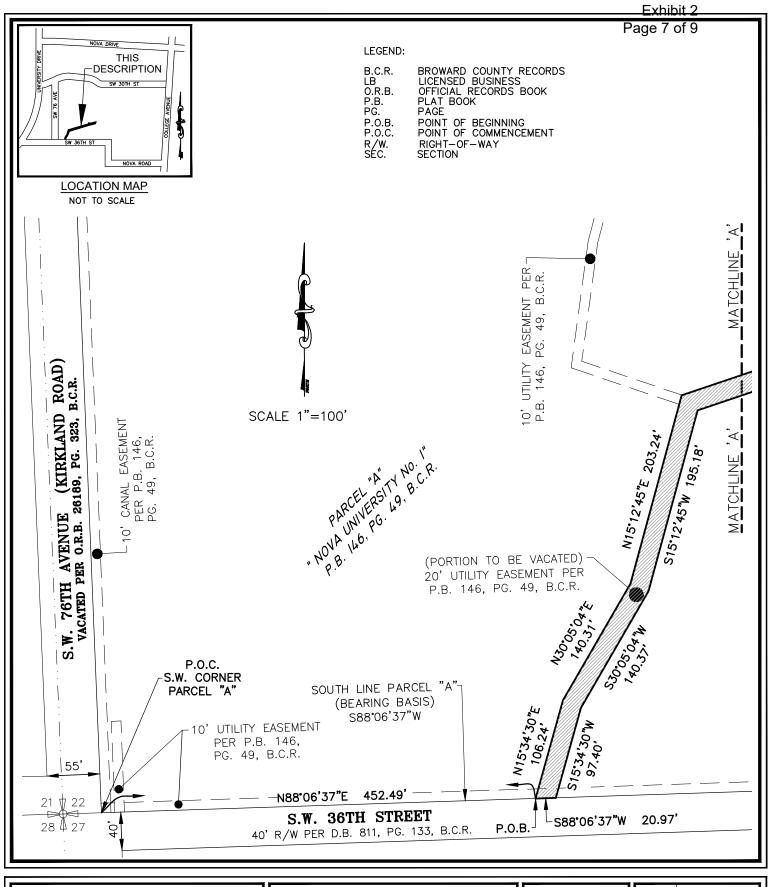
A PORTION OF PARCEL "A", "NOVA UNIVERSITY NO.1" P.B. 146, PG. 49, B.C.R.

TOWN OF DAVIE BROWARD COUNTY FLORIDA

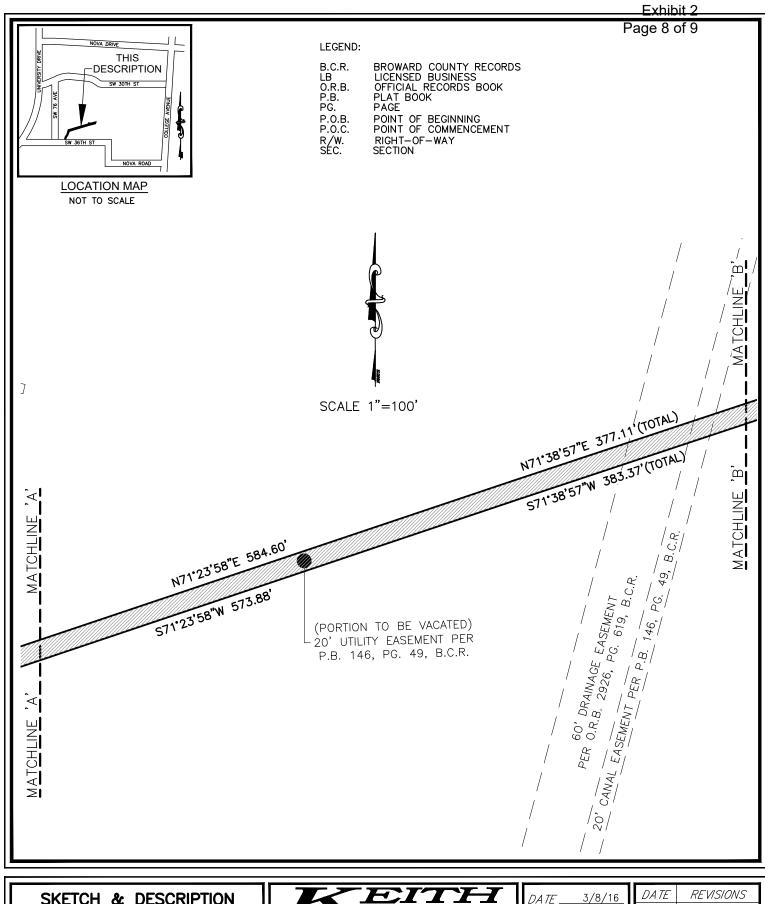
EITH
a ASSOCIATES INC
consulting engineers
301 EAST ATLANTIC BOULEVARD
POMPANO BEACH, FLORIDA 33060-6643
(954) 788–3400 FAX (954) 788–3500 EMAIL: mail@keith-associates.com LB NO. 6860
SHFFT 1 OF 4

DRAWING NO. 08343.03 Utility Easement Vacation-SKD.dwg

<i>DATE</i> 3/8/16_	DATE	RE VISIONS
SCALE N/A		
FIELD BKN/A		
DWNG. BYS.M.		
CHK. BY M.M.M.		



DATE **REVISIONS** SKETCH & DESCRIPTION DATE 3/8/16 __ consulting SCALE AS SHOWN 20' UTILITY EASEMENT VACATION engineers 301 EAST ATLANTIC BOULEVARD POMPANO BEACH, FLORIDA 33060-6643 (954) 788-3400 FAX (954) 788-3500 FIELD BK.. PORTION OF PARCEL "A", "NOVA UNIVERSITY NO.1" EMAIL: mail@keith-associates.com LB NO. 6860 P.B. 146, PG. 49, B.C.R. DWNG. BY_ SHEET_ OF _ CHK. BY_ M.M.M DRAWING NO. 08343.03 Utility Easement Vacation-SKD.dwg TOWN OF DAVIE BROWARD COUNTY FLORIDA



SKETCH & DESCRIPTION 20' UTILITY EASEMENT VACATION A PORTION OF PARCEL "A", "NOVA UNIVERSITY NO.1" P.B. 146, PG. 49, B.C.R.

BROWARD COUNTY

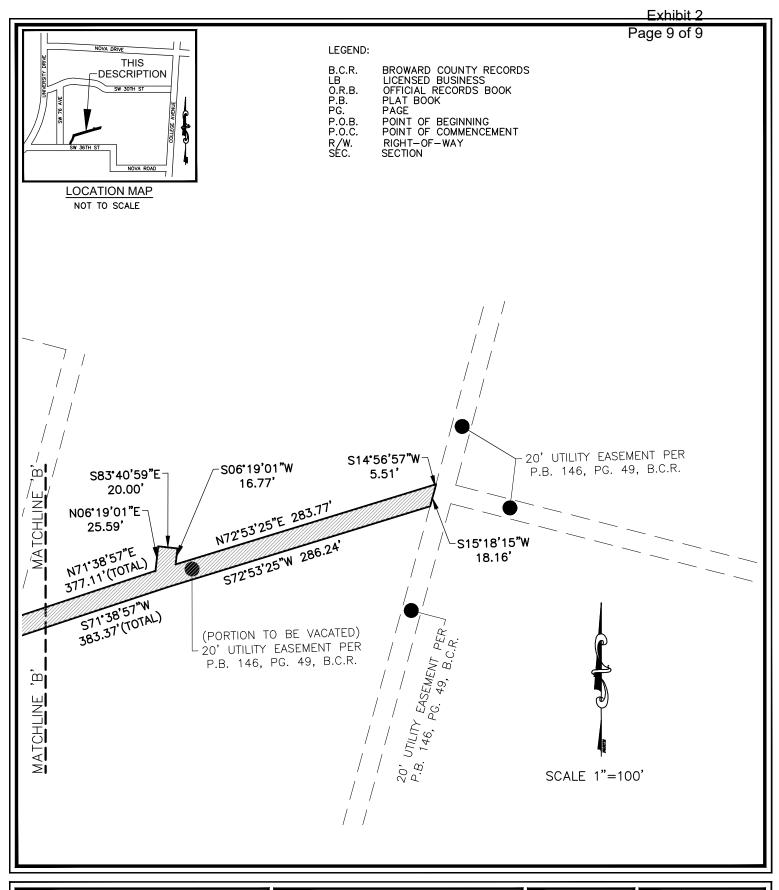
FLORIDA

TOWN OF DAVIE



SCALE AS SHOWN	
FIELD BKN/A	
DWNG. BYS.M.	
CHK. BY M.M.M.	

	5/	7 <i>CC </i>	<u> </u>	_ UF _	4
DRAWING	NO.	08343.03	Utility	Easement	Vacation-SKD.dwg



SKETCH & DESCRIPTION 20' UTILITY EASEMENT VACATION A PORTION OF PARCEL "A", "NOVA UNIVERSITY NO.1" P.B. 146, PG. 49, B.C.R.

BROWARD COUNTY

FLORIDA

TOWN OF DAVIE

ASSOCIATES INC CONSULTING ENGINEERS 301 EAST ATLANTIC BOULEVARD POMPANO BEACH, FLORIDA 33060-6643 (954) 788-3400 FAX (954) 788-3500 EMAIL: mail@keith-associates.com LB NO. 6860

 SHEET
 4
 OF
 4

 DRAWING
 NO.
 08343.03
 Utility
 Easement
 Vacation-SKD.dwg

DATE	REVISIONS
	DATE