Board of County Commissioners, Broward County, Florida Environmental Protection and Growth Management Department Planning and Development Management Division



# Application to Change or Waive Requirements of the Broward County Land Development Code

INSTRU	ICT	O	10
INDIK		IUI	$c_{\nu}$

This form is used to apply for changes or waivers to requirements of development permit applications processed under the Broward County Land Development Code. These include changes or waivers to the following:

#### **ROADWAY RELATED**

Non-Vehicular Access Lines
 Roadway Improvements (such as turn lanes, busbays traffic signals, etc.)

Right-of-Way Dedications
 Sidewalks and Paved Access

5. Design Criteria

PROJECT INFORMATION

Plat/Site Plan Name TARA

#### **NON-ROADWAY RELATED**

- 6. Design Criteria
- 7. Waste Water Disposal/Source of Potable Water
- 8. Fire Protection
- 9. Parks and/or School Dedications
- 10. Impact/Concurrency Fee(s)
- 11. Environmental Impact Report
- Other Changes

For your application to be officially accepted for processing and scheduled for a County Commission meeting, you must complete this application in full. The owner/agent certification (on the reverse side of this form) must be signed and notarized with the appropriate documentation attached. Please type this application or print legibly in <a href="mailto:black ink">black ink</a>.

Plat/SitePlan Number 015-UP-94 Plat Book - Page 162/20 (If recorded)

Owner/Applicant AKAI ESTATES, LLC Phone 954-325-7504

Address 333 LAS OLAS WAY CUIT FT, LAUP, State FL, Zin Code 333301

Owner's E-mail Address ALEXYO @ ME. COM Fax # 954-337-0620
Agent SCHWEBKE-SHISKIN & ASSOCIATES, INC. Phone 954 - 435-7010
Contact Person RONALD A. FRITZ, ASSISTANT VICE PRESIDENT
Address 3240 CORPORATE WAY City MIRAMAR State FL Zip Code 33025
Agent's E-mail Address rfritz@shiskin.com Fax# 954-438-3288
PROPOSED CHANGES
Use this space below to provide the following information and clearly describe the proposed changes you are requesting. If you are requesting changes to a specific staff recommendation(s) listed in a Development Review Report, please specify the staff recommendation number(s). If you are requesting a waiver or variation of a provision of the Land Development Code, please cite the specific section(s).
Staff Recommendation No(s). SEE ATTACHED LETTER
Land Development Code citation(s) NONE
Have you contacted anyone in County Government regarding this request?
If yes, indicate name(s), department and date <u>JEAN-PAUL PEREZ &amp; KARINA</u>
DA LUZ - PLANNING & DEVELOPMENT
Narrative explaining proposed changes in detail <u>including the desired result and justification for the request</u> (attach additional sheet if necessary):
SEE ATTACHED LETTER

Exhibit 6

REQUIRED DOCUMENTATION: Submit one (1) original of each document and electronic copy of 14 of each item listed below. Each document listed below must also be submitted electronically as a separate pdf on a CD, flash drive, etc.

All requests listed on this application must include the following documents:

- Letter from the applicable municipality, dated within six (6) months of this application, stating the city's position on this request.
- **Approved or recorded plat** (a survey and site plan <u>may be accepted</u> for single family and duplex applications. Please consult with Planning and Development Management Division staff).
- A check for the application fees (if applicable) made payable to: Broward County Board of County Commissioners. Please consult the Development Permit Application Fee Schedule.

For ROADWAY RELATED items (1 through 5) listed under INSTRUCTIONS on Page 1 of this form, the following additional documents are also required:

- The proposed site plan (2 original) which shows, at a minimum, the on-site traffic circulation system, adjacent roadway details, and the location of all existing and proposed driveway(s). The site plan must provide relevant dimensions and must be drawn to scale.
- Signed and sealed drawings (2 original) clearly illustrating the proposed change(s). The drawings must provide relevant dimensions and must be drawn to scale.
- A valid Pre-Application approval letter from the Florida Department of Transportation is required for all roadway and/or access related applications which abut a Trafficway that is functionally classified as a State Road. This requirement includes the creation or amendment of vehicular access and/or any improvements requiring permits from the State.

For NON-ROADWAY RELATED items (6 through 12) listed under INSTRUCTIONS on Page 1 of this

form, please consult with Planning and Development Management staff to determine any a required documentation.	additional		
OWNER/AGENT CERTIFICATION			
State of FLORIDA			
County of BROWARD			
This is to certify that I am the ewner/agent of the property described in this application formation supplied herein are true and correct to the best of my knowledge. By signing application, ewner/agent specifically agrees to allow access to the described property at times by County personnel for the purpose of verification of information provided by ewn Signature of ewner/agent	this reasonable		
The foregoing instrument was acknowledged before me by means of physical prese	ence or		
online notarization, this 22 day of JUNE, 2020 (year			
By(name of person acknowledging) who is personally known to me or has presented as	5		
personally known to me or has presented as identification.			
Signature of Notary Kuthlean C. Shishin Notary Public - State of Florida Commission # GG 953500			
	Comm. Expires Mar 11, 2024		
AT ALEEN E. SHISKIN	through National Netary Assn.		
FOR PLANNING AND DEVELOPMENT MANAGEMENT DIVISION USE ONLY	through National Netary Assn.		
FOR PLANNING AND DEVELOPMENT MANAGEMENT DIVISION USE ONLY  Time_3:00pa_Application Date_7 30 20 Acceptance Date_7 30 20  Comments Due_8 9 20 C.C. Mtg. Date_10 6 70 Fee \$_4	olzo I		
FOR PLANNING AND DEVELOPMENT MANAGEMENT DIVISION USE ONLY  Time 3:00 p. Application Date 7 30 20 Acceptance Date 7 30 Comments Due 8 19 20 C.C. Mtg. Date 10 6 20 Fee \$ 4 Report Due 8 3 10 20 Adjacent City 20 50 A.	0/20 1,140.		
FOR PLANNING AND DEVELOPMENT MANAGEMENT DIVISION USE ONLY  Time_3:00pa Application Date_7(30/20 Acceptance Date_7(30/20 C.C. Mtg. Date_10/6/20 Fee \$_4  Report Due_8(31/70 Adjacent City_2050A.	0/20 1,140.		
FOR PLANNING AND DEVELOPMENT MANAGEMENT DIVISION USE ONLY  Time 3:00 p. Application Date 7/30/20 Acceptance Date 7/30  Comments Due 8/19/20 C.C. Mtg. Date 10/6/70 Fee \$ 4  Report Due 8/30/70 Adjacent City 200500.  Plats Site Plans/Drawings City Letter F	0 20  ,140.  DOT Letter		
FOR PLANNING AND DEVELOPMENT MANAGEMENT DIVISION USE ONLY  Time_3:00pn_Application Date_7 30 20 Acceptance Date_7 30  Comments Due_8 9 20 C.C. Mtg. Date_10 6 20 Fee \$_4  Report Due_8 31 70 Adjacent City_205000.  Plats Site Plans/Drawings City Letter F  Other (Describe)  Title of Request_NVAL Amondment_and_Medification_to_flat  Distribute to: Engineering Traffic Engineering	DOT Letter  Travited No.		
FOR PLANNING AND DEVELOPMENT MANAGEMENT DIVISION USE ONLY  Time3:00_p Application Date7 30 20	DOT Letter  Travited No.		
FOR PLANNING AND DEVELOPMENT MANAGEMENT DIVISION USE ONLY  Time_3:00pn_Application Date_7 30 20 Acceptance Date_7 30  Comments Due_8 9 20 C.C. Mtg. Date_10 6 20 Fee \$_4  Report Due_8 31 70 Adjacent City_205000.  Plats Site Plans/Drawings City Letter F  Other (Describe)  Title of Request_NVAL Amondment_and_Medification_to_flat  Distribute to: Engineering Traffic Engineering	DOT Letter  Travited No.		
FOR PLANNING AND DEVELOPMENT MANAGEMENT DIVISION USE ONLY  Time 3:00	DOT Letter  Travited No.		

### **EXHIBIT "A"**

# PLAT OF "TARA", AS RECORDED IN PLAT BOOK 162 AT PAGE 20, OF THE PUBLIC RECORDS OF BROWARD COUNTY, FLORIDA

# BROWARD COUNTY PROPERTY APPRAISER PROPERTY IDENTIFICATION NUMBERS

LOT NUMBER	OWNER	<b>IDENTIFICATION NUMBER</b>
1	Akai Estates, LLC	5039-36-15-0010
2	Akai Estates, LLC	5039-36-15-0020
3	Akai Estates, LLC	5039-36-15-0030
4	Akai Estates, LLC	5039-36-15-0040
5	Akai Estates, LLC	5039-36-15-0050
Parcel "A"	Akai Estates, LLC	5039-36-15-0170

All of the above parcels effected by the Application to Change or Waive Requirements of the Broward County Land Development Code as shown on the plat of "Tara", as recorded in Plat Book 162 at Page 20, of the Public Records of Broward County, Florida, all lying and being in the Southeast 1/4 of Section 25, Township 50 South, Range 39 East and the Northeast 1/4 of Section 36, Township 50 South, Range 39 East, Town of Southwest Ranches, Broward County, Florida.

October 26, 2020

Josie P. Sesodia, AICP, Director
Environmental Protection and Growth Management Department
PLANNING AND DEVELOPMENT MANAGEMENT DIVISION
1 North University Dr. Suite 102A
Plantation, FL 33324

Re: Delegation Request for TARA Plat - Plat Book 162, Page 60 Broward County Reference Number: 015-UP-94

Dear Josie,

Based on several meetings with representatives of Broward County and the Town of Southwest Ranches we are requesting the nullification of all requirements and conditions previously approved by Broward County Board of County Commissioners on November 10, 2015. In addition, this request amends the following:

- 1) Amends the NVAL along the South Limits of the Road Easement adjacent to the South Right-of-Way Line of Griffin Road, per the attached sketch and legal description. This request is to provide a permanent 50.02 foot allowed access opening along the South Limits of the Road Easement at the Northwest corner of Lot One (1), starting at the West property line of Lot One (1). This request is also to designate the 50.02 foot allowed access opening as a permanent Right-in, Right-out condition.
- 2) Amends the NVAL along the West Limits of the Road Easement adjacent to the West Right-of-Way Line Southwest 184<sup>th</sup> Avenue, per the attached sketch and legal description. This request is to eliminate the two (2) 50 foot allowed right turns only access openings along the West Limits of the Road Easement adjacent to the West Right-of-Way Line of Southwest 184<sup>th</sup> Avenue, the first centered on the South line of Lot One (1) and the North line of Lot Two (2) and the second centered on the South line of Lot Three (3) and the North Line of Lot Four (4). This request is also the elimination of the East-West portion of the NVAL lying 25 feet North of the South line of Lot One (1) being 79 feet in length, the elimination of the East-West portion of the NVAL lying 25 feet North of the South line of Lot Three (3) being 79 feet in length and the elimination of the East-West portion of the NVAL lying 25 feet North of the South line of Lot Three (3) being 79 feet in length and the elimination of the East-West portion of the NVAL lying 25 feet South of the North line of Lot Four (4) being 79 feet in length.

Josie P. Sesodia, AICP, Director
Environmental Protection and Growth Management Department
PLANNING AND DEVELOPMENT MANAGEMENT DIVISION
Page Two

- 3) Amends that portion the NVAL line along the West limits of the existing Road Easement, per the attached sketch and legal description. This request is to eliminate the NVAL lying in the Southeasterly corner of Lot 4 and the Easterly portion of Parcel "A", being designed for a future right turn lane, adjacent to the West Right-of-Way Line of Southwest 184<sup>th</sup> Avenue. This portion of the existing NVAL being more particularly described as the West limits of the 100 foot transition and the West limits of the 150 foot storage of the Road Easement. This request also includes the elimination the NVAL along the Chamfer of the Road Easement adjacent to the unnamed dedicated Right-of-Way, commonly known as Southwest 49<sup>th</sup> Street.
- 4) Amends the NVAL along the South Right-of-Way Line and along the North Right-of-Way Line of the unnamed dedicated Right-of-Way, commonly known as Southwest 49<sup>th</sup> Street, per the attached sketch and legal description. This request is to eliminate the NVAL for the designated 100 feet in length along the North Right-of-Way Line and corner chord of the Road Easement. This request also includes the elimination of the NVAL for the designated 100 feet in length along the South Right-of-Way Line and corner chord of the Right-of-Way.
- 5) Amends the NVAL along Southwest 184<sup>th</sup> Avenue, per the attached sketch and legal description. This request is to eliminate the entire allowed full access opening at the unnamed dedicated Right-of-Way, commonly known as Southwest 49<sup>th</sup> Street. This request is also to provide a new NVAL across the undesignated allowed full access opening at the unnamed dedicated Right-of-Way, commonly known as Southwest 49<sup>th</sup> Street.

Should you have any questions during your review or require additional information, please do not hesitate to contact me at 954-288-4474 or rfritz@shiskin.com.

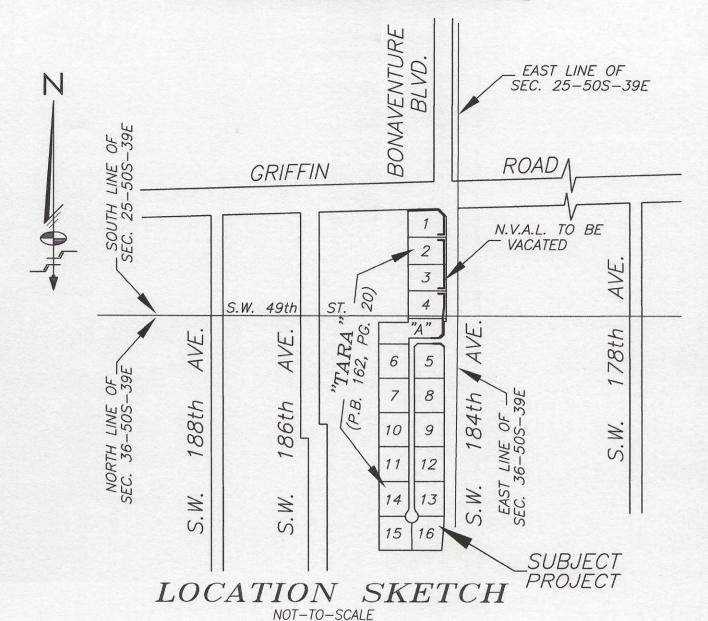
Regards,

Schwebke-Shiskin & Associates, Inc.

Ronald A. Fritz, P.L.S. Assistant Vice President

RAF/vf

# SKETCH TO ACCOMPANY LEGAL DESCRIPTION OLD NON-VEHICULAR ACCESS LINE



LEGEND:

DENOTES POINT OF COMMENCEMENT P.O.C. U.E. DENOTES UTILITY EASEMENT DENOTES POINT OF BEGINNING P.O.B. D.E. DENOTES DRAINAGE EASEMENT P.O.T. DENOTES POINT OF TERMINATION MAINT. DENOTES MAINTENANCE P.B. DENOTES PLAT BOOK EASMT. DENOTES EASEMENT 0.R.B. DENOTES OFFICIAL RECORDS BOOK DRAIN. DENOTES DRAINAGE PG. DENOTES PAGE N.V.A.L. DENOTES NON-VEHICULAR ACCESS LINE DENOTES CENTER LINE PGS. DENOTES PAGES

> EXHIBIT "B" SHEET 1 OF 5 SHEETS



Schwebke-Shiskin & Associates, Inc. LAND SURVEYORS-ENGINEERS-LAND PLANNERS - 3240 CORPORATE WAY-MIRAMAR, FL 33025 Schwebke-Shiskin

FAX No. (954)438-3288 OF PHONE No.(954)435-7010

ORDER NO. 203348

DATE: OCT. 22, 2014

THIS IS NOT A "BOUNDARY SURVEY" CERTIFICATE OF AUTHORIZATION No. LB-87

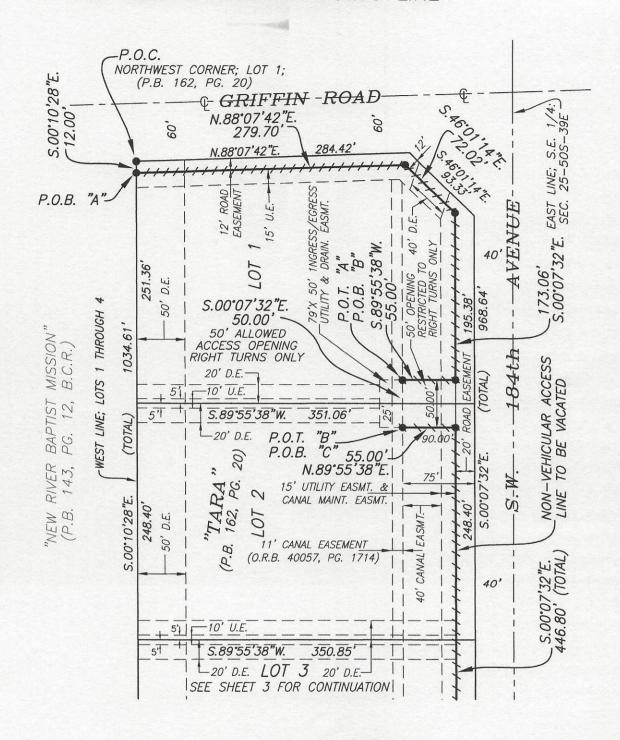
PREPARED UNDER MY SUPERVISION:

RONALD A. FRITZ, ASSISTANT VICE PRESIDENT FLORIDA PROFESSIONAL LAND SURVEYOR No. 2767

REVISIONS LIMITS OF NVAL 06/17/20 #211259

# SKETCH TO ACCOMPANY LEGAL DESCRI OLD NON-VEHICULAR ACCESS LINE





**EXHIBIT** SHEET 2 OF 5 SHEETS



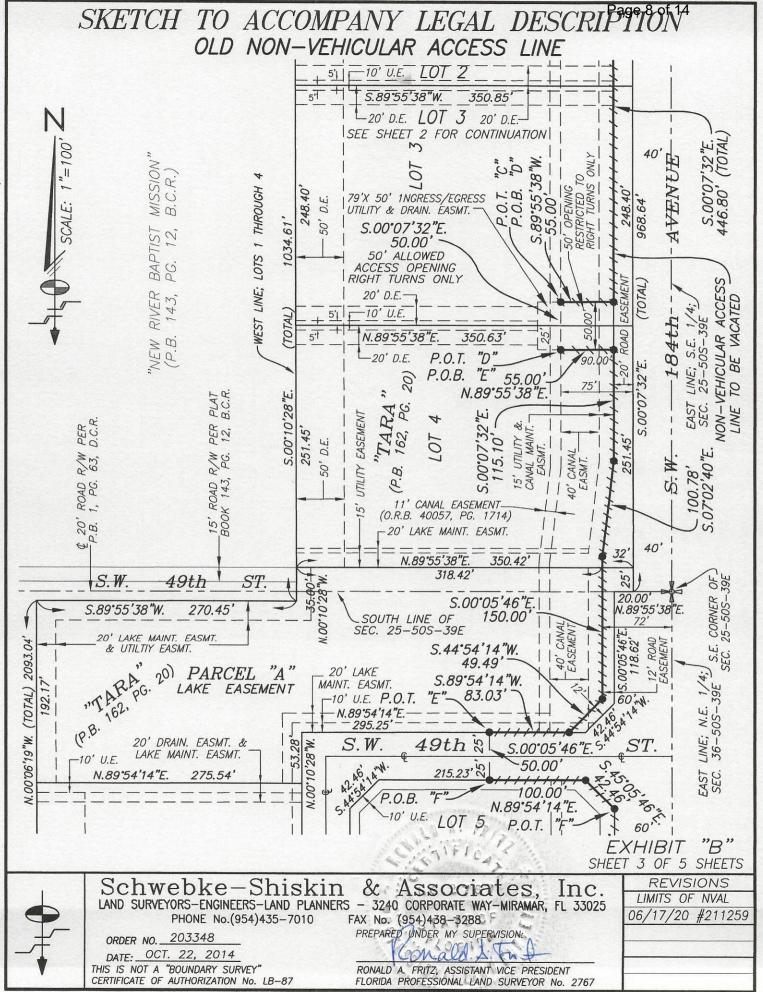
Schwebke-Shiskin & Associates, LAND SURVEYORS-ENGINEERS-LAND PLANNERS - 3240 CORPORATE WAY-MIRAMAR, PHONE No. (954)435-7010 FAX No. (954)438-3288

ORDER NO. 203348 DATE: OCT. 22, 2014

THIS IS NOT A "BOUNDARY SURVEY" CERTIFICATE OF AUTHORIZATION No. LB-87

PREPARED UNDER MY SUPERVISION: RONALD A. FRITZ, ASSISTANT VICE PRESIDENT FLORIDA PROFESSIONAL LAND SURVEYOR No. 2767

REVISIONS		
LIMITS OF NVAL		
06/17/20 #211259		



# LEGAL DESCRIPTION TO ACCOMPANY SKETCH OLD NON-VEHICULAR ACCESS LINE

#### LEGAL DESCRIPTION:

BEING A PORTION OF THE EXISTING NON-VEHICULAR ACCESS LINE AS SHOWN ON PARCEL "A" AND LOTS 1 THROUGH 4, INCLUSIVE, ACCORDING TO THE PLAT OF "TARA", AS RECORDED IN PLAT BOOK 162 AT PAGE 20, OF THE PUBLIC RECORDS OF BROWARD COUNTY, FLORIDA, BEING MORE PARTICULARLY DESCRIBED AS FOLLOWS:

COMMENCE AT THE NORTHWEST CORNER OF SAID LOT 1; THENCE SOUTH OO DEGREES 10 MINUTES 28 SECONDS EAST, ALONG THE WEST LINE OF SAID LOT 1, FOR 12.00 FEET TO THE POINT OF BEGINNING "A" OF THE FOLLOWING DESCRIBED NON-VEHICULAR ACCESS LINE; THENCE NORTH 88 DEGREES 07 MINUTES 42 SECONDS EAST, ALONG A LINE THAT IS 12.00 FEET SOUTH OF, AS MEASURED AT RIGHT ANGLES TO, THE NORTH LINE OF SAID LOT 1, FOR 279.70 FEET; THENCE SOUTH 46 DEGREES 01 MINUTES 14 SECONDS EAST, ALONG A LINE THAT IS PARALLEL WITH AND 12.00 FEET SOUTHWESTERLY OF, AS MEASURED AT RIGHT ANGLES TO, THE NORTHEASTERLY LINE OF SAID LOT 1, FOR 72.02 FEET; THENCE SOUTH 00 DEGREES 07 MINUTES 32 SECONDS EAST, ALONG A LINE THAT IS PARALLEL WITH AND 20.00 FEET WEST OF, AS MEASURED AT RIGHT ANGLES TO, THE EAST LINE OF SAID LOT 1, FOR 173.06 FEET; THENCE SOUTH 89 DEGREES 55 MINUTES 38 SECONDS WEST, ALONG A LINE THAT IS PARALLEL WITH AND 25.00 FEET NORTH OF, AS MEASURED AT RIGHT ANGLES TO THE SOUTH LINE OF SAID LOT 1, FOR 55.00 FEET TO THE POINT OF TERMINATION "A" OF SAID NON-VEHICULAR ACCESS LINE AND THE POINT OF BEGINNING "B" OF AN ALLOWED 50 FOOT WIDE ACCESS OPENING; THENCE SOUTH OO DEGREES 07 MINUTES 32 SECONDS EAST, ALONG A LINE THAT IS PARALLEL WITH AND 75.00 FEET WEST OF. AS MEASURED AT RIGHT ANGLES TO, THE EAST LINE OF SAID LOTS 1 AND 2, FOR 50.00 FEET TO THE POINT OF TERMINATION "B" OF SAID ALLOWED 50 FOOT WIDE ACCESS OPENING AND THE POINT OF BEGINNING "C" OF THE FOLLOWING DESCRIBED NON-VEHICULAR ACCESS LINE; THENCE NORTH 89 DEGREES 55 MINUTES 38 SECONDS EAST, ALONG A LINE THAT IS PARALLEL WITH AND 25.00 FEET SOUTH OF, AS MEASURED AT RIGHT ANGLES TO, THE NORTH LINE OF SAID LOT 2, FOR 55.00 FEET; THENCE SOUTH OO DEGREES O7 MINUTES 32 SECONDS EAST. ALONG A LINE THAT IS PARALLEL WITH AND 20.00 FEET WEST OF, AS MEASURED AT RIGHT ANGLES TO, THE EAST LINE OF SAID LOTS 2 AND 3, FOR 446.80 FEET; THENCE SOUTH 89 DEGREES 55 MINUTES 38 SECONDS WEST, ALONG A LINE THAT IS PARALLEL WITH AND 25.00 FEET NORTH OF. AS MEASURED AT RIGHT ANGLES TO, THE SOUTH LINE OF SAID LOT 3, FOR 55.00 FEET TO THE POINT OF TERMINATION "C" OF SAID NON-VEHICULAR ACCESS LINE AND THE POINT OF BEGINNING "D" OF THE FOLLOWING DESCRIBED 50.00 FOOT WIDE ALLOWED ACCESS OPENING; THENCE SOUTH 00 DEGREES 07 MINUTES 32 SECONDS EAST, ALONG A LINE THAT IS 75.00 FEET WEST OF, AS MEASURED AT RIGHT ANGLES TO, THE EAST LINE OF SAID LOT 3 AND 4, FOR 50.00 FEET TO THE POINT OF TERMINATION "D" OF SAID 50 FOOT WIDE ALLOWED ACCESS OPENING AND THE POINT OF BEGINNING "E" OF THE FOLLOWING DESCRIBED NON-VEHICULAR ACCESS LINE; THENCE NORTH 89 DEGREES 55 MINUTES 38 SECONDS EAST, ALONG A LINE THAT IS PARALLEL WITH AND 25.00 FEET SOUTH OF, AS MEASURED AT RIGHT ANGLES TO, THE NORTH LINE OF SAID LOT 4, FOR 55.00 FEET; THENCE SOUTH OO DEGREES OF MINUTES 32 SECONDS EAST, ALONG A LINE THAT IS PARALLEL WITH AND 20.00 FEET WEST OF, AS MEASURED AT RIGHT ANGLES TO, THE EAST LINE OF SAID LOT 4, FOR 115.10 FEET; THENCE SOUTH 07 DEGREES 02 MINUTES 40 SECONDS WEST

(CONTINUED ON SHEET 5 OF 5 SHEETS)

EXHIBIT "B" SHEET 4 OF 5 SHEETS



Schwebke-Shiskin & Associates, Inc. LAND SURVEYORS-ENGINEERS-LAND PLANNERS - 3240 CORPORATE WAY-MIRAMAR, FL 33025

PHONE No.(954)435-7010

PREPARED UNDER MY SUPERVISION:

RONALD A. FRITZ, ASSISTANT VICE PRESIDENT FLORIDA PROFESSIONAL LAND SURVEYOR No. 2767

ORDER NO. 203348

DATE: OCT. 22, 2014

THIS IS NOT A "BOUNDARY SURVEY"

PREPARED UNDER MY

RONALD A. FRITZ, ASS

REVISIONS LIMITS OF NVAL 06/17/20 #211259

## LEGAL DESCRIPTION TO ACCOMPANY SKE OLD NON-VEHICULAR ACCESS LINE

### LEGAL DESCRIPTION:

(CONTINUED FROM SHEET 4 OF 5 SHEETS)

FOR 100.78 FEET; THENCE SOUTH 00 DEGREES 05 MINUTES 46 SECONDS EAST. ALONG A LINE THAT IS PARALLEL WITH AND 72.00 FEET WEST OF, AS MEASURED AT RIGHT ANGLES TO. THE EAST LINE OF THE NORTHEAST 1/4 OF SECTION 36, TOWNSHIP 50 SOUTH, RANGE 39 EAST, AS SHOWN ON THE SAID PLAT OF "TARA", FOR 150.00 FEET; THENCE SOUTH 44 DEGREES 54 MINUTES 14 SECONDS WEST, ALONG A LINE THAT IS 12.00 FEET NORTHWESTERLY OF, AS MEASURED AT RIGHT ANGLES TO, THE SOUTHEASTERLY LINE OF SAID PARCEL "A", FOR 49.49 FEET; THENCE SOUTH 89 DEGREES 54 MINUTES 14 SECONDS WEST, ALONG THE SOUTHERLY LINE OF SAID PARCEL "A". FOR 83.03 FEET TO THE POINT OF TERMINATION "E" OF A NON-VEHICULAR ACCESS LINE: THENCE SOUTH OO DEGREES OS MINUTES 46 SECONDS EAST, AT RIGHT ANGLES TO THE LAST AND NEXT DESCRIBED COURSES, FOR 50.00 FEET TO THE POINT OF BEGINNING "F" OF A NON-VEHICULAR ACCESS LINE; THENCE NORTH 89 DEGREES 54 MINUTES 14 SECONDS FAST. ALONG THE NORTH LINE OF SAID LOT 5, FOR 100.00 FEET; THENCE SOUTH 45 DEGREES 05 MINUTES 46 SECONDS EAST, ALONG THE NORTHEASTERLY LINE OF SAID LOT 5, FOR 42.46 FEET TO THE POINT OF TERMINATION "F" OF A NON-VEHICULAR ACCESS LINE; ALL LYING AND BEING IN THE SOUTHEAST 1/4 OF SECTION 25, TOWNSHIP 50 SOUTH, RANGE 39 EAST AND THE NORTHEAST 1/4 OF SECTION 36, TOWNSHIP 50 SOUTH, RANGE 39 EAST, TOWN OF SOUTHWEST RANCHES, BROWARD COUNTY, FLORIDA.

## SURVEYOR'S NOTES:

- 1) BEARINGS SHOWN HEREON REFER TO AN ASSUMED BEARING OF SOUTH 88 DEGREES 07 MINUTES 42 SECONDS WEST ALONG THE CENTER LINE OF GRIFFIN ROAD AS SHOWN ON THE HEREIN REFERENCED PLAT OF "TARA".
- 2) ORDERED BY: JCR HOLDINGS
- 3) AUTHENTIC COPIES OF THIS SKETCH AND LEGAL DESCRIPTION MUST BEAR THE ORIGINAL SIGNATURE AND SEAL OF THE ATTESTING FLORIDA LICENSED SURVEYOR AND MAPPER.

EXHIBIT "B" SHEET 5 OF 5 SHEETS

REVISIONS

06/17/20 #211259

LIMITS OF NVAL



Schwebke-Shiskin & Associates, Inc. LAND SURVEYORS-ENGINEERS-LAND PLANNERS - 3240 CORPORATE WAY-MIRAMÁR, FL 33025

PHONE No. (954)435-7010 FAX No. (954)438-3288

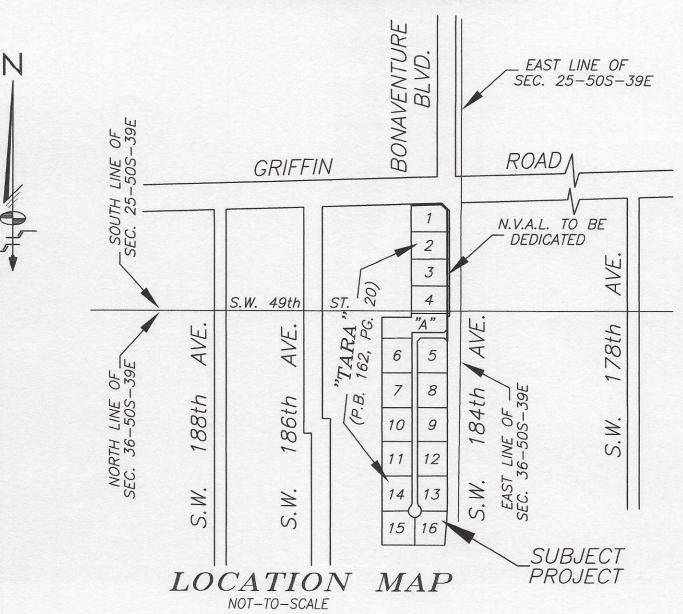
PREPARED UNDER MY SUPERVISION

ORDER NO. 203348 DATE: OCT. 22, 2014

THIS IS NOT A "BOUNDARY SURVEY"
CERTIFICATE OF AUTHORIZATION No. LB-87

RONALD A. FRITZ, ASSISTANT VICE PRESIDENT FLORIDA PROFESSIONAL LAND SURVEYOR No. 2767

# SKETCH TO ACCOMPANY LEGAL DESCRIPTION NEW NON-VEHICULAR ACCESS LINE



## LEGEND:

P.O.C. DENOTES POINT OF COMMENCEMENT U.E. DENOTES UTILITY EASEMENT P.O.B. DENOTES POINT OF BEGINNING D.E. DENOTES DRAINAGE EASEMENT P.O.T. DENOTES POINT OF TERMINATION MAINT. DENOTES MAINTENANCE P.B. DENOTES PLAT BOOK EASMT. DENOTES EASEMENT 0.R.B. DENOTES OFFICIAL RECORDS BOOK DRAIN. DENOTES DRAINAGE PG. N.V.A.L. DENOTES NON-VEHICULAR ACCESS LINE DENOTES PAGE

DENOTES CENTER LINE PGS. DENOTES PAGES

> EXHIBIT "C" SHEET 1 OF 4 SHEETS

> > REVISIONS

06/17/20 #211259

LIMITS OF NVAL



Schwebke-Shiskin Associates LAND SURVEYORS-ENGINEERS-LAND PLANNERS - 3240 CORPORATE WAY-MIRAMAR, FL 33025

PHONE No.(954)435-7010

FAX No. (954)438-3288 F C PREPARED UNDER MY SUPERVISION.

DATE: OCT. 22, 2014 THIS IS NOT A "BOUNDARY SURVEY" CERTIFICATE OF AUTHORIZATION No. LB-87

ORDER NO. 203348

RONALD A. FRITZ, ASSISTANT VICE PRESIDENT FLORIDA PROFESSIONAL LAND SURVEYOR No. 2767

# SKETCH TO ACCOMPANY LEGAL DESCRIPTION NEW NON-VEHICULAR ACCESS LINE

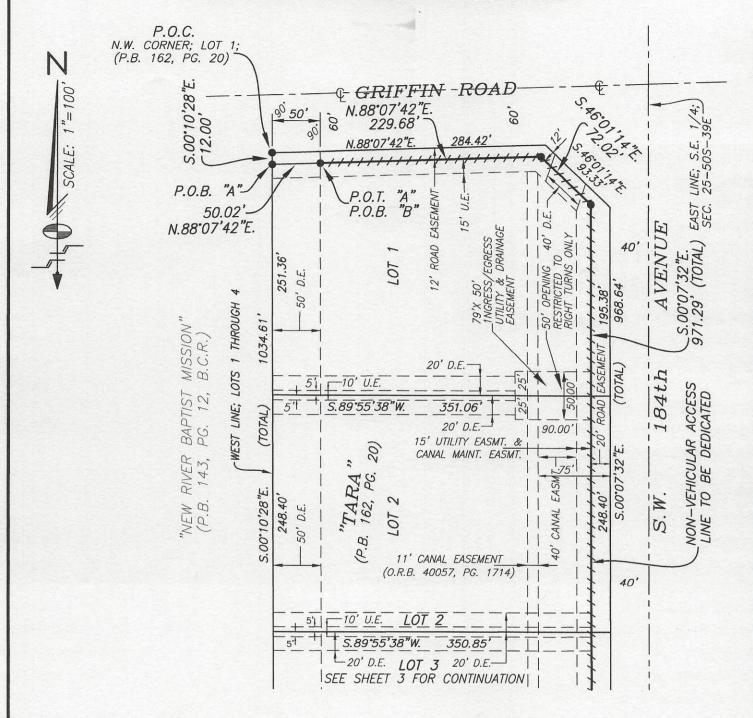


EXHIBIT "C" SHEET 2 OF 4 SHEETS



Schwebke-Shiskin & Associates, Inc.

PHONE No. (954)435-7010 FAX No. (954)438-3288 TE OF PREPARED JUNDER MY SUPERVISION:

ORDER NO. 203348

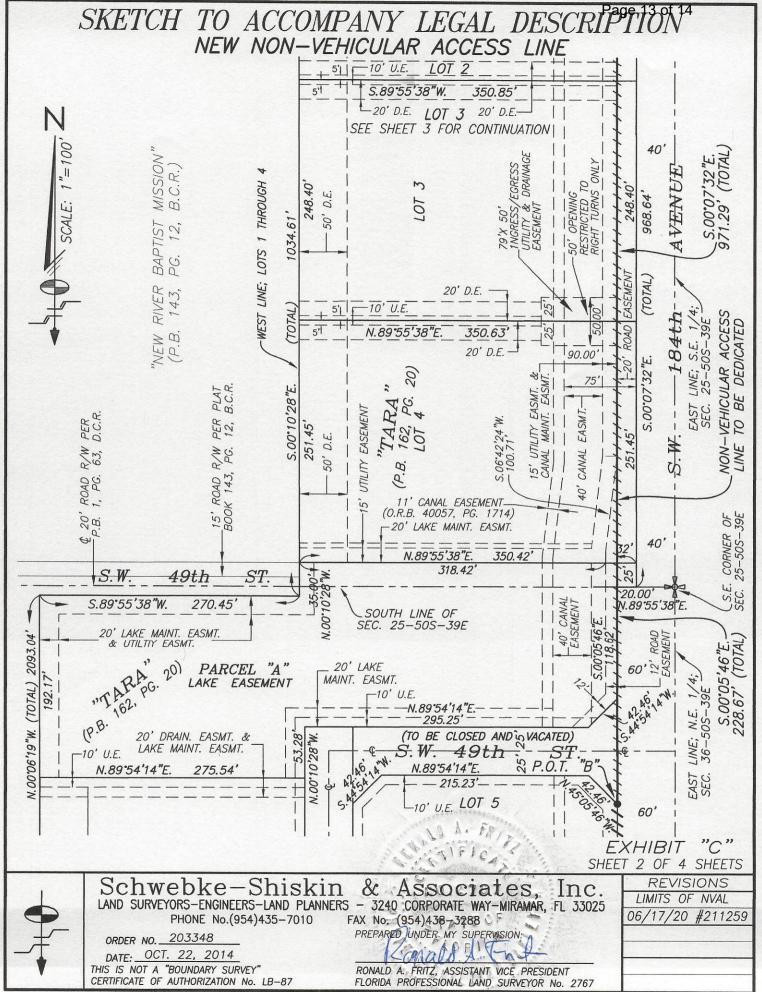
DATE: OCT. 22, 2014

THIS IS NOT A "BOUNDARY SURVEY"

CERTIFICATE OF AUTHORIZATION No. LB-87

RONALD A. FRITZ, ASSISTANT VICE PRESIDENT FLORIDA PROFESSIONAL LAND SURVEYOR No. 2767

KEV	110	ION	5
LIMITS	OF	NVA	4L
06/17/	20	#21	1259



## LEGAL DESCRIPTION TO ACCOMPANY SKETCH NEW NON-VEHICULAR ACCESS LINE

#### LEGAL DESCRIPTION:

BEING A PORTION OF THE EXISTING NON-VEHICULAR ACCESS LINE, AS SHOWN ON LOTS 1 THROUGH 4, INCLUSIVE, ACCORDING TO THE PLAT OF "TARA", AS RECORDED IN PLAT BOOK 162 AT PAGE 20, OF THE PUBLIC RECORDS OF BROWARD COUNTY, FLORIDA; TOGETHER WITH THE PROPOSED NON-VEHICULAR ACCESS LINE, LYING WITHIN A PORTION OF LOT 4, TRACT "A" AND THE PUBLIC RIGHT-OF-WAY (KNOWN AS SOUTHWEST 49TH STREET, ACCORDING TO THE PLAT OF "TARA", AS RECORDED IN PLAT BOOK 162 AT PAGE 20, OF THE PUBLIC RECORDS OF BROWARD COUNTY, FLORIDA; BEING MORE PARTICULARLY DESCRIBED AS FOLLOWS:

COMMENCE AT THE NORTHWEST CORNER OF SAID LOT 1; THENCE SOUTH 00 DEGREES 10 MINUTES 28 SECONDS EAST, ALONG THE WEST LINE OF SAID LOT 1, FOR 12.00 FEET TO THE POINT OF BEGINNING "A" OF A 50.00 FOOT WIDE ALLOWED ACCESS OPENING TO THE FRONTAGE ROAD ONLY; THENCE NORTH 88 DEGREES 07 MINUTES 42 SECONDS EAST, ALONG A LINE THAT IS PARALLEL WITH AND 12.00 FEET SOUTH OF, AS MEASURED AT RIGHT ANGLES TO, THE NORTH LINE OF SAID LOT 1, FOR 50.02 FEET TO THE POINT OF TERMINATION "A" OF SAID 50.00 FOOT WIDE ALLOWED ACCESS OPENING TO THE FRONTAGE ROAD ONLY AND THE POINT OF BEGINNING "B" OF A NON-VEHICULAR ACCESS LINE: THENCE CONTINUE NORTH 88 DEGREES 07 MINUTES 42 SECONDS EAST, ALONG THE LAST DESCRIBED COURSE, FOR 229.68 FEET; THENCE SOUTH 46 DEGREES 01 MINUTES 14 SECONDS EAST, ALONG A LINE THAT IS PARALLEL WITH AND 12.00 FEET SOUTHWESTERLY OF, AS MEASURED AT RIGHT ANGLES TO, THE NORTHEASTERLY LINE OF SAID LOT 1, FOR 72.02 FEET; THENCE SOUTH 00 DEGREES 07 MINUTES 32 SECONDS EAST, ALONG A LINE THAT IS PARALLEL WITH AND 20.00 FEET WEST OF, AS MEASURED AT RIGHT ANGLES TO, THE EAST LINE OF SAID LOTS 1 THROUGH 4, INCLUSIVE, AND ITS SOUTHERLY PROLONGATION, FOR 971.29 FEET TO A POINT OF INTERSECTION WITH THE SOUTH LINE OF THE SAID SOUTHEAST 1/4 OF SAID SECTION 25, TOWNSHIP 50 SOUTH, RANGE 39 EAST; SAID POINT OF INTERSECTION ALSO BEING ON THE NORTH LINE OF THE SAID NORTHEAST 1/4 OF SAID SECTION 36, TOWNSHIP 50 SOUTH, RANGE 39 EAST: SAID LAST DESCRIBED COURSE ALSO BEING ALONG A LINE THAT IS PARALLEL WITH AND 60.00 FEET WEST OF, AS MEASURED AT RIGHT ANGLES TO, THE EAST LINE OF THE SAID SOUTHEAST 1/4 OF SAID SECTION 25, TOWNSHIP 50 SOUTH, RANGE 39 EAST: THENCE SOUTH 00 DEGREES 05 MINUTES 46 SECONDS EAST, ALONG A LINE THAT IS PARALLEL WITH AND 12.00 FEET WEST OF, AS MEASURED AT RIGHT ANGLES TO, THE EAST LINE OF SAID TRACT "A", AS SHOWN ON THE SAID PLAT OF "TARA" AND ITS NORTHERLY AND SOUTHERLY EXTENSION FOR 228.67 FEET TO THE POINT OF TERMINATION "B" OF A NON-VEHICULAR ACCESS LINE; SAID LAST DESCRIBED COURSE ALSO BEING ALONG A LINE THAT IS PARALLEL WITH AND 62.00 FEET WEST OF, AS MEASURED AT RIGHT ANGLES TO, THE EAST LINE OF SAID SECTION 36, TOWNSHIP 50 SOUTH, RANGE 39 EAST; SAID POINT OF TERMINATION "B" BEING THE INTERSECTION OF THE NORTHEASTERLY LINE AND EAST LINE OF LOT 5, AS SHOWN ON THE SAID PLAT OF "TARA"; ALL LYING AND BEING IN THE SOUTHEAST 1/4 OF SECTION 25, TOWNSHIP 50 SOUTH, RANGE 39 EAST AND THE NORTHEAST 1/4 OF SAID SECTION 36, TOWNSHIP 50 SOUTH, RANGE 39 EAST, TOWN OF SOUTHWEST RANCHES, BROWARD COUNTY, FLORIDA.

#### SURVEYOR'S NOTES:

- 1) BEARINGS AS SHOWN HEREON REFER TO AN ASSUMED BEARING OF SOUTH 88 DEGREES 07 MINUTES 42 SECONDS WEST ALONG THE CENTER LINE OF GRIFFIN ROAD AS SHOWN ON THE HEREIN REFERENCED PLAT OF "TARA".
- 2) ORDERED BY: JCR HOLDINGS
- 3) AUTHENTIC COPIES OF THIS SKETCH AND LEGAL DESCRIPTION MUST BEAR THE ORIGINAL SIGNATURE AND SEAL OF THE ATTESTING FLORIDA LICENSED SURVEYOR AND MAPPER.

EXHIBIT "C" SHEET 4 OF 4 SHEETS



# Schwebke-Shiskin & Associates, Inc. LAND SURVEYORS-ENGINEERS-LAND PLANNERS - 3240 CORPORATE WAY-MIRAMAR, FL 33025

PHONE No. (954)435-7010 FAX No. (954)438-32881 COPERATE AND PROPERTY SUPERIYES AND PROPERTY SUPERTY SUPERIYES AND PROPERTY SUPERIYES AND PROPERTY SUPERIYES AND

ORDER NO. 203348

DATE: OCT. 22, 2014

THIS IS NOT A "BOUNDARY SURVEY"
CERTIFICATE OF AUTHORIZATION No. LB-87

PREPARE	UNDER	MY SUF	PERVISION	<b>V</b> :
16	MARA	1.40		

RONALD A. FRITZ, ASSISTANT VICE PRESIDENT FLORIDA PROFESSIONAL LAND SURVEYOR No. 2767

REV	115	IONS
LIMITS	OF	NVAL
06/17/.	20	#211259