Application Number 029-MP-19



URBAN PLANNING DIVISION

1 N. University Drive, Box 102A · Plantation, FL 33324 · T: 954-357-6634 · F: 954-357-6521 · Broward.org/Planning

Application to Change or Waive Requirements of the Broward County Land Development Code

INSTRUCTIONS

This form is used to apply for changes or waivers to requirements of development permit applications processed under the Broward County Land Development Code. These include changes or waivers to the following:

ROADWAY RELATED

I. Non-Vehicular Access Lines

- 2. Roadway Improvements (such as turn lanes, bus bays traffic signals, etc.)
- 3. Right-of-Way Dedications
- 4. Sidewalks and Paved Access
- 5. Design Criteria

NON-ROADWAY RELATED

- 6. Design Criteria
- 7. Waste Water Disposal/Source of Potable Water
- 8. Fire Protection
- 9. Parks and/or School Dedications
- 10. Impact/Concurrency Fee(s)
- 11. Environmental Impact Report
- 12. Other Changes

For your application to be officially accepted for processing and scheduled for a County Commission meeting, you must complete this application in full. The owner/agent certification (on the reverse side of this form) must be signed and notarized with the appropriate documentation attached. Please type this application or print legibly in **black ink**.

Project Information						
Plat/Site Plan Name						
Gateway Luxury Apartments						
Plat/Site Number		Plat Book - Page (if recorded)				
029-MP-19		P.B. 184 P. 446-447	P.B. 184 P. 446-447			
Owner/Applicant/Petitioner Name				-		
US Gateway Investments LLC						
Address		City	State	Zip		
950 N Powerline Road		Pompano Beach	FL	33069		
Phone	Email					
(561)568-8045	kamil@hurok.com					
Agent for Owner/Applicant/Petitioner Contact Pe		Contact Person				
KEITH		Tiffany Crump				
Address		City	State	Zip		
301 East Atlantic Blvd.		Pompano Beach	FL	33060		
Phone	Email					
(954) 788-3400	tcrump@keithteam.com					
Folio(s)						
484234480010						
Location						
East side of Powerline Road	Dr M	Martin Luther King Boulevard and	NW 9th Stre	eet		
north side/corner north street name		street name / side/corner		t name		



Proposed Changes

Use this space below to provide the following information and clearly describe the proposed changes you are requesting. If you are requesting changes to a specific staff recommendation(s) listed in a Development Review Report, please specify the staff recommendation number(s). If you are requesting a waiver or variation of a provision of the Land Development Code, please cite the specific section(s).

Staff Recommendation No(s).

Land Development Code citation(s)

Have you contacted anyone in County Government regarding this request?

🗆 No

X Yes

If yes, indicate name(s), department and date

Diego Penaloza, Urban Planning Division, 12/07/2022

Narrative explaining proposed changes in detail including the desired result and justification for the request (attach additional sheet if necessary):

1. Close the current 50-foot access opening along North Powerline Road located 55.08 feet south of the northern plat limits.

2. Create two (2) new access openings:

a)Create a 38.26 feet ingress and egress opening along North Powerline Road located 27.50 feet south of the northern plat limits.

b)Reduce the length of the NVAL along NW 9th Street from 264.1 feet with a 164.1 foot opening to 100 feet east of the corner chord.

A FDOT pre-application letter has accepted the changes to the opening.

REQUIRED DOCUMENTATION

Submit one (1) original and copy of each document listed below.

- 1. Narrative clearly describing proposed changes. Be sure to include detailed information of opening location, size, etc.
- 2. Letter from the applicable municipality, dated within six (6) months of this application, stating the city's position on this request.
- 3. Agreement and Title Opinion for staff review (contact staff for more information).
- 4. A valid pre-application approval letter from the Florida Department of Transportation, if applicable.
- 5. Approved or recorded plat. (A survey and site plan may be accepted for single family and duplex applications. Please consult with Urban Planning Division staff.)
- 6. A check for the application fees (if applicable) made payable to: Broward County Board of County Commissioners. Please consult the Development Permit Application Fee Schedule.

For ROADWAY RELATED items (1 through 5) listed under INSTRUCTIONS on Page 1 of this form, the following additional documents are also required:

- The proposed site plan (2 original) which shows, at a minimum, the on-site traffic circulation system, adjacent roadway details, and the location of all existing and proposed driveway(s). The site plan must provide relevant dimensions and must be drawn to scale.
- 2. Signed and sealed drawings (2 original) clearly illustrating the proposed change(s). The drawings must provide relevant dimensions and must be drawn to scale.
- 3. A valid Pre-Application approval letter from the Florida Department of Transportation is required for all roadway and/or access related applications which abut a Trafficway that is functionally classified as a State Road. This requirement includes the creation or amendment of vehicular access and/or any improvements requiring permits from the State.

For NON-ROADWAY RELATED items (6 through 12) listed under INSTRUCTIONS on Page 1 of this form, please consult with Urban Planning Division staff to determine any additional required documentation.

All documents listed must also be submitted electronically as a separate pdf on a CD, flash drive, etc.



NOTARY PUBLIC: Owner/Agent Certification				
This is to certify that I am the owner/agent of the property described in this application and that all information supplied herein is true and correct to the best of my knowledge. By signing this application, owner/agent specifically agrees to allow access to described property at reasonable times by County personnel for the purpose of verification of information provided by owner/agent.				
Owner/Agent Signature	Date	12/29/22		
	NOTARY PUBLIC			
STATE OF FLORIDA COUNTY OF BROWARD				
		nysical presence online notarization,		
this 2944 day of Decemb	e, 20 <u>ZZ</u> , who p is per	rsonally known to me 🗖 has produced		
as ider	tification.			
Michael Vouder Name of Notary Typed, Printed or Stamped	Mesley Signature of Nota	ry Public – State of Florida		
Notary Public State of Florida Michael J Vonder Meulen My Commission HH 323023 Expires 11/2/2026 HIH 32 3023				
Notary Seal (or Title or Rank)	Serial Number (if	applicable)		
For Office Use Only Application Type/Title of Request				
NVAL Application				
Application Date	Acceptance Date	Fee the C (110) and		
22922. Comments Due	01 3 2023 Report Due	\$ 2,410.00 CC Meeting Date		
1/23/23	TRD	TBD		
Adjacent City or Cities				
NONE, NIA				
🖻 Plats 🖬 Site F	Plans City Letter	FDOT Letter		
Dother: Survay				
Distribute To	□ Traffic Engineering	☐ Mass Transit		
□ Other:				
Comments				
Received By				
Diego Penaloza.				

3

Exhibit 6 Page 4 of 13



April 18, 2023

Josie Sesodia, Director Resilient Environmental Department Urban Planning Division 1 N. University Drive Plantation, FL 33324

RE: Hurok Plat NVAL Amendment Narrative Plat Book 183, Page 446-447 Location: 950 N Powerline Road, Pompano Beach

Dear Ms. Sesodia;

US Gateway Investments, LLC. (Owner) is the owner of the property included on the HUROK Plat, recorded in Plat Book 183, Page 446 of the Public Records of Broward County, Florida. The Plat is generally located on the southeast corner of Powerline Road and Hammondville Road in the City of Pompano Beach.

On behalf of Owner, KEITH is proposing to amend the existing Non-Vehicular Access Line to correspond with the driveway connections on the site plan, which have been approved by the City. The Owner proposes to develop the vacant property as a 128-unit residential project (Plat Note Amendment under separate application). This NVAL application proposes the following:

1. Close the current 50-foot access opening along Powerline Road located 55.08 feet south of the northern plat limits.

2. Create two (2) new access openings:

- a) Create a 90-foot feet ingress and egress opening along Powerline Road with a centerline 45 feet south of the northern plat limits.
- b) Reduce the length of the NVAL along NW 9th Street from 264.1 feet with a 164.1foot opening to 100 feet east of the corner chord.

The purpose for this request is to allow efficient ingress/egress and proper functionality from Powerline Road and emergency egress from N.W. 9th Street. An FDOT pre-application letter has accepted the changes to the opening and there is no adjacent city within 200 feet. There are no previous conditions of approval.

www.KEITHteam.com

NVAL Amendment Narrative Page 2 of 2

Attached for your records is a copy of the City No Objection Letter, Recorded Plat, Survey, (3) Sketch and Descriptions (existing and proposed NVAL, and proposed access easement) and Site Plan. The access easement is required by the Florida Department of Transportation (FDOT) and is at the northern portion of the site. It is recorded in P.B. 183, PG. 446 on the Hurok plat. The existing easement conflicts with the proposed site plan, therefore, it will be replaced with a new cross access easement (Exhibit D).

If you have any questions or require additional information, please do not hesitate to contact me.

Respectfully Submitted,

illog and

Tiffany Crump Planner II



- 1. THE LEGAL DESCRIPTION SHOWN HEREON WAS PREPARED BY THE SURVEYOR, BASED ON LIMITS PROVIDED BY THE CLIENT.
- 2. KEITH AND ASSOCIATES, INC. CERTIFICATE OF AUTHORIZATION NUMBER IS L.B. #6860
- 3. NOT VALID WITHOUT THE ORIGINAL SIGNATURE AND SEAL OR AN ENCRYPTED DIGITAL SIGNATURE OF A FLORIDA PROFESSIONAL SURVEYOR AND MAPPER.
- 4. IT IS A VIOLATION OF THE STANDARDS OF PRACTICE RULE 5J-17 OF THE FLORIDA ADMINISTRATIVE CODE, TO ALTER THIS SKETCH AND DESCRIPTION WITHOUT THE EXPRESSED PRIOR WRITTEN CONSENT OF THE SURVEYOR. ADDITIONS AND DELETIONS MADE TO THE FACE OF THIS SKETCH AND DESCRIPTION WILL MAKE THIS DOCUMENT INVALID.
- 5. THIS SKETCH AND DESCRIPTION DOES NOT CONSTITUTE A BOUNDARY SURVEY.
- 6. LANDS SHOWN HEREON ARE BASED ON AN ASSUMED BEARING OF NORTH 88°56'35" EAST ALONG THE NORTH LINE OF PARCEL "A", "HUROK, AS RECORDED IN PLAT BOOK 183, PAGE 447, OF THE PUBLIC RECORDS OF BROWARD COUNTY FLORIDA.
- 7. LANDS SHOWN HEREON WERE NOT ABSTRACTED FOR RIGHT OF WAY, EASEMENTS, OWNERSHIP, OR OTHER INSTRUMENTS OF RECORD
- 8. THE INTENDED SCALE FOR THIS SKETCH IS 1"=50' OR SMALLER



LOCATION MAP: NOT TO SCALE

LEGEND:

CENTERLINE

- Δ CENTRAL ANGLE
- B.C.R. BROWARD COUNTY RECORDS
- L ARC LENGTH
- O.R.B. OFFICIAL RECORDS BOOK
- P.B. PLAT BOOK
- P.O.B. POINT OF BEGINNING P.O.C. POINT OF COMMENCEMENT
- P.O.T. POINT OF TERMINATION
- R RADIUS

CERTIFICATION:

I HEREBY CERTIFY THAT THE ATTACHED SKETCH & DESCRIPTION OF THE HEREON DESCRIBED PROPERTY IS DEPICTED TO THE BEST OF MY KNOWLEDGE AND BELIEF AND THE INFORMATION AS WRITTEN UNDER MY DIRECTION ON AUGUST 26, 2022. MEETS THE STANDARDS OF PRACTICE RULE 5J-17 OF THE FLORIDA ADMINISTRATIVE CODE, PURSUANT TO SECTION 472.027, FLORIDA STATUTES, SUBJECT TO THE QUALIFICATIONS NOTED HEREON.

KEITH & ASSOCIATES, INC. CONSULTING ENGINEERS

TIMOTHY H. GRAY PROFESSIONAL SURVEYOR AND MAPPER FLORIDA REGISTRATION, PSM 6604 (FOR THE FIRM)

SKETCH & DESCRIPTION		DATE08/26/22	DATE	REVISIONS
A PORTION OF PARCEL "A"	KEITH	SCALE1" = 50'		
"HUROK" P.B. 183, PG. 447, B.C.R.	301 EAST ATLANTIC BOULEVARD POMPANO BEACH, FLORIDA 33060-6643 (954) 788-3400 FAX (954) 788-3500 EMAIL: mail@KEITHteam.com LB NO. 6860	FIELD BK. <u>N/A</u> DWNG. BY ZH		
	SHEET <u>1</u> OF <u>4</u> DRAWING NO. <u>12697.00</u> _SKOD_NVAL	снк. ву <u>тн</u>		

LEGAL DESCRIPTION:

Exhibit 6 Page 7 of 13

THAT CERTAIN NON-VEHICULAR ACCESS LINE LYING IN PARCEL "A", "HUROK", ACCORDING TO THE PLAT THEREOF AS RECORDED IN PLAT BOOK 183, PAGE 447, OF THE PUBLIC RECORD OF BROWARD COUNTY, FLORIDA. BEING MORE PARTICULARLY DESCRIBED AS FOLLOWS:

(1) BEGINNING AT THE SOUTHEAST CORNER OF SAID PARCEL "A", THENCE S89°10'14"W, ALONG THE SOUTH LINE OF SAID PARCEL "A" 264.10 FEET; THENCE N43°31'57"W, 35.94 FEET TO A POINT OF CURVATURE OF A NON-TANGENT CURVE CONCAVE TO THE WEST HAVING A RADIUS OF 1982.08 FEET, A RADIAL BEARING FROM SAID POINT BEARS N86°04'41"W; THENCE NORTHERLY ALONG THE ARC OF SAID CURVE THROUGH A CENTRAL ANGLE OF 04°00'42" AND AN ARC LENGTH OF 138.78 FEET TO REFERENCE POINT A, SAID POINT ALSO BEING A POINT OF TERMINATION OF SAID NON-VEHICULAR ACCESS LINE.

TOGETHER WITH:

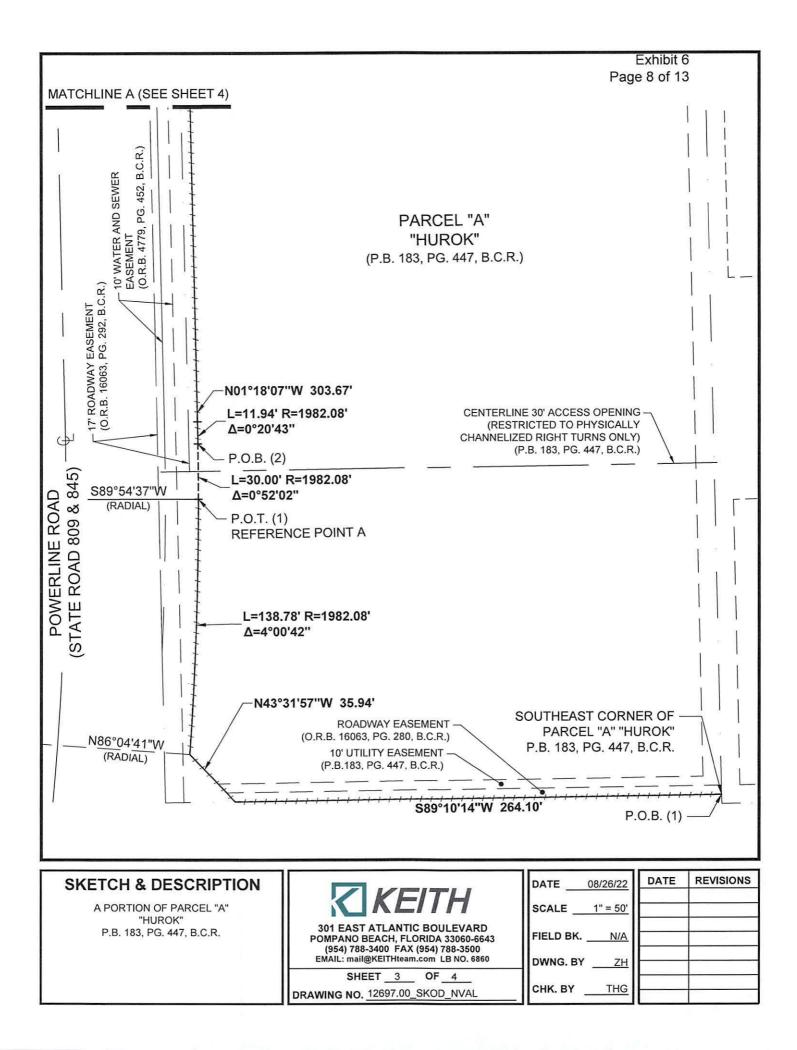
(2) COMMENCING AT THE AFOREMENTIONED REFERENCE POINT A, SAID POINT ALSO BEING A POINT OF CURVATURE OF A CURVE CONCAVE TO THE WEST HAVING A RADIUS OF 1982.08, A RADIAL BEARING FROM SAID POINT BEARS S89°54'37"W; THENCE NORTHERLY ALONG THE ARC OF SAID CURVE, THROUGH A CENTRAL ANGLE OF 0°52'02" AND AN ARC LENGTH OF 30.00 FEET TO THE POINT OF BEGINNING; THENCE CONTINUE ALONG SAID CURVE, THROUGH A CENTRAL ANGLE OF 0°20'43" AND AN ARC LENGTH OF 11.94 FEET; THENCE NO1°18'07"W, 303.67 FEET TO REFERENCE POINT B, SAID POINT BEING A POINT OF TERMINATION OF SAID NON-VEHICULAR ACCESS LINE.

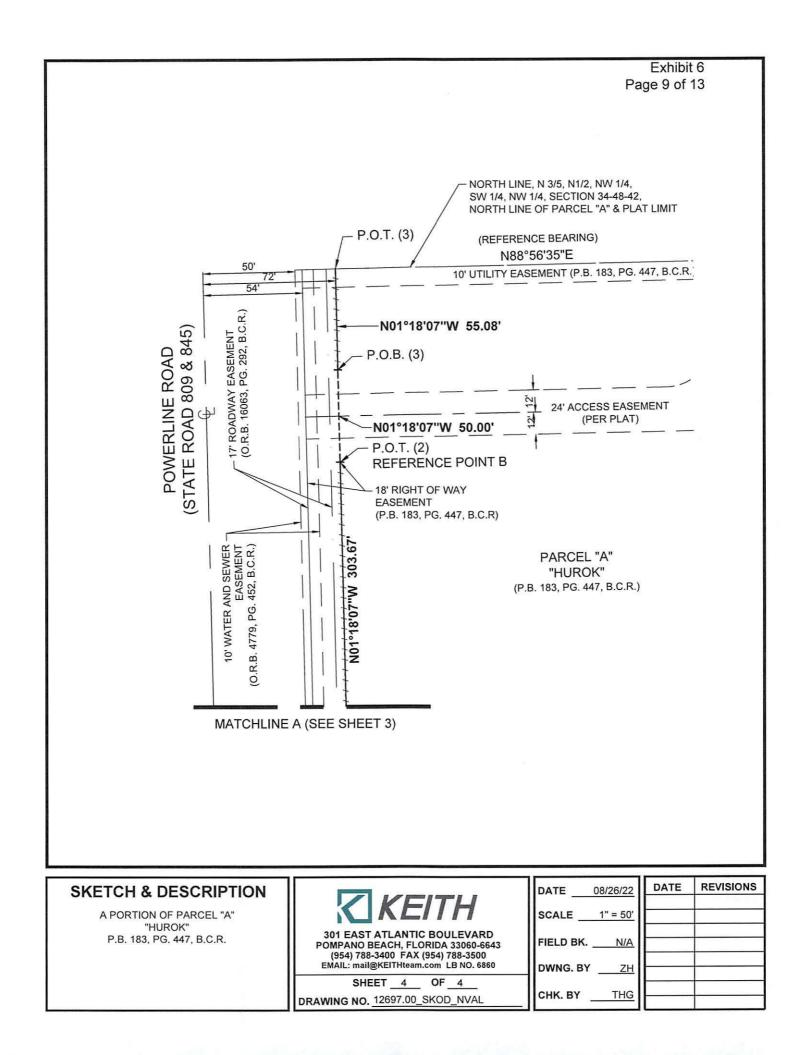
TOGETHER WITH:

(3) COMMENCING AT THE AFOREMENTIONED REFERENCE POINT B, THENCE N01°18'07"W, 50.00 FEET TO THE POINT OF BEGINNING; THENCE CONTINUE N01°18'07"W, 55.08 FEET TO A POINT OF TERMINATION.

SAID LANDS LYING IN THE CITY OF POMPANO BEACH, BROWARD COUNTY, FLORIDA.

				Contraction of the second s
SKETCH & DESCRIPTION		DATE08/26/22	DATE	REVISIONS
A PORTION OF PARCEL "A" "HUROK"	KEITH	SCALE1" = 50'		
P.B. 183, PG. 447, B.C.R.	301 EAST ATLANTIC BOULEVARD POMPANO BEACH, FLORIDA 33060-6643 (954) 788-3400 FAX (954) 788-3500	FIELD BK. <u>N/A</u>		
	EMAIL: mail@KEITHteam.com LB NO. 6860	DWNG. BY <u>ZH</u>		
	SHEET 2 OF 4	CHK. BY THG		
	DRAWING NO. 12697.00_SKOD_NVAL			





SURVEY NOTES:

- 1. THE LEGAL DESCRIPTION SHOWN HEREON WAS PREPARED BY THE SURVEYOR, BASED ON LIMITS PROVIDED BY THE CLIENT.
- 2. KEITH AND ASSOCIATES, INC. CERTIFICATE OF AUTHORIZATION NUMBER IS L.B. #6860
- 3. NOT VALID WITHOUT THE ORIGINAL SIGNATURE AND SEAL OR AN ENCRYPTED DIGITAL SIGNATURE OF A FLORIDA PROFESSIONAL SURVEYOR AND MAPPER.
- 4. IT IS A VIOLATION OF THE STANDARDS OF PRACTICE RULE 5J-17 OF THE FLORIDA ADMINISTRATIVE CODE, TO ALTER THIS SKETCH AND DESCRIPTION WITHOUT THE EXPRESSED PRIOR WRITTEN CONSENT OF THE SURVEYOR. ADDITIONS AND DELETIONS MADE TO THE FACE OF THIS SKETCH AND DESCRIPTION WILL MAKE THIS DOCUMENT INVALID.
- 5. THIS SKETCH AND DESCRIPTION DOES NOT CONSTITUTE A BOUNDARY SURVEY.
- LANDS SHOWN HEREON ARE BASED ON AN ASSUMED BEARING OF NORTH 88°56'35" EAST ALONG THE NORTH LINE OF PARCEL "A", "HUROK, AS RECORDED IN PLAT BOOK 183, PAGE 447, OF THE PUBLIC RECORDS OF BROWARD COUNTY FLORIDA.
- 7. LANDS SHOWN HEREON WERE NOT ABSTRACTED FOR RIGHT OF WAY, EASEMENTS, OWNERSHIP, OR OTHER INSTRUMENTS OF RECORD
- 8. THE INTENDED SCALE FOR THIS SKETCH IS 1"=50' OR SMALLER

LEGEND:

- CENTERLINE
- Δ CENTRAL ANGLE
- B.C.R. BROWARD COUNTY RECORDS
- L ARC LENGTH
- O.R.B. OFFICIAL RECORDS BOOK
- P.B. PLAT BOOK
- P.O.B. POINT OF BEGINNING
- P.O.C. POINT OF COMMENCEMENT
- P.O.T. POINT OF TERMINUS
- R RADIUS

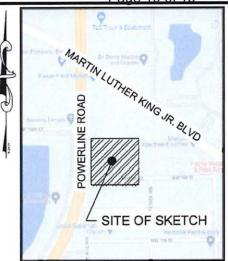
CERTIFICATION:

I HEREBY CERTIFY THAT THE ATTACHED SKETCH & DESCRIPTION OF THE HEREON DESCRIBED PROPERTY IS DEPICTED TO THE BEST OF MY KNOWLEDGE AND BELIEF AND THE INFORMATION AS WRITTEN UNDER MY DIRECTION ON OCTOBER 4, 2022. MEETS THE STANDARDS OF PRACTICE RULE 5J-17 OF THE FLORIDA ADMINISTRATIVE CODE, PURSUANT TO SECTION 472.027, FLORIDA STATUTES, SUBJECT TO THE QUALIFICATIONS NOTED HEREON.

KEITH & ASSOCIATES, INC. CONSULTING ENGINEERS

MICHAEL M. MOSSEY PROFESSIONAL SURVEYOR AND MAPPER FLORIDA REGISTRATION, PSM 5660 (FOR THE FIRM)

SKETCH & DESCRIPTION		DATE 10/04/22	DATE	REVISIONS
			11/14/22	
A PORTION OF PARCEL "A" "HUROK"		SCALE <u>1" = 50'</u>	12/13/22	LIMITS CHANGE (PER ENGINEER)
P.B. 183, PG. 447, B.C.R.	301 EAST ATLANTIC BOULEVARD	FIELD BK. N/A		
	POMPANO BEACH, FLORIDA 33060-6643 (954) 788-3400 FAX (954) 788-3500			
	EMAIL: mail@KEITHteam.com LB NO. 6860	DWNG. BY		
	SHEET <u>1</u> OF <u>4</u>			
	DRAWING NO. 12697.00_SKOD_NVAL-updated	CHK. BY THG		



LOCATION MAP: NOT TO SCALE

LEGAL DESCRIPTION:

A NON-VEHICULAR ACCESS LINE, BEING A PORTION OF PARCEL "A", "HUROK", ACCORDING TO THE PLAT THEREOF AS RECORDED IN PLAT BOOK 183, PAGE 447, OF THE PUBLIC RECORD OF BROWARD COUNTY, FLORIDA. BEING MORE PARTICULARLY DESCRIBED AS FOLLOWS:

COMMENCING AT THE SOUTHEAST CORNER OF SAID PARCEL "A", THENCE SOUTH 89°10'14" WEST, ALONG THE SOUTH LINE OF SAID PARCEL "A" 164.10 FEET TO THE POINT OF BEGINNING; THENCE CONTINUE SOUTH 89°10'14" WEST, ALONG SAID SOUTH LINE, 100.00 FEET; THENCE NORTH 43°31'57" WEST, 35.94 FEET TO A POINT ON A NON-TANGENT CURVE CONCAVE TO THE WEST, HAVING A RADIUS OF 1982.08 FEET (A RADIAL BEARING FROM SAID POINT BEARS NORTH 86°04'41" WEST); THENCE NORTHEASTERLY ALONG THE ARC OF SAID CURVE, HAVING A CENTRAL ANGLE OF 05°13'27" AND AN ARC LENGTH OF 180.72 FEET TO A POINT OF TANGENCY; THENCE NORTH 01°18'07" WEST, 318.67 FEET TO A POINT OF TERMINUS OF SAID NON-VEHICULAR ACCESS LINE.

SAID LANDS LYING IN THE CITY OF POMPANO BEACH, BROWARD COUNTY, FLORIDA.

			DATE	REVISIONS
SKETCH & DESCRIPTION		DATE10/04/22	DATE	LIMITS CHANGE
		0.001100 000 000	11/14/22	(PER ARCHITECT)
A PORTION OF PARCEL "A"		SCALE	12/13/22	LIMITS CHANGE (PER ENGINEER)
"HUROK"	301 EAST ATLANTIC BOULEVARD		04/18/23	LEGAL DESCRIPTION
P.B. 183, PG. 447, B.C.R.	POMPANO BEACH, FLORIDA 33060-6643	FIELD BK. <u>N/A</u>		
	(954) 788-3400 FAX (954) 788-3500			
	EMAIL: mail@KEITHteam.com LB NO, 6860	DWNG. BY <u>ZH</u>		
	SHEET 2 OF 4			
	DRAWING NO. 12697.00_SKOD_NVAL-updated	CHK. BY THG		
	Drowing NO			

